### #ONENYC











### EAST SIDE COASTAL RESILIENCY PROJECT

Project Area One - Conceptual Design Update December 1<sup>st</sup> and 7<sup>th</sup>, 2016

# CONCEPTUAL DESIGN UPDATE Project Area One

December 1<sup>st</sup> and 7<sup>th</sup>, 2016

- 1. Project Status
- 2. Project Area 1 Inputs and Considerations
- 3. Concept Design Update
- 4. Next Steps/Discussion


- 1. Project Status
- 2. Project Area 1 Inputs and Considerations
- 3. Concept Design Update
- 4. Next Steps/Discussion

#### **Project Goals**

- Provide a reliable, integrated flood protection system;
   minimize use of closure structures and deployables
- Improve waterfront open spaces and access
- Respond quickly to the urgent need for increased flood protection and resiliency
- Achieve implementation milestones and project funding allocations as established by HUD



Context



The Plan for a Strong and Just City

The City of New York
Mayor Bill de Blasio
Strong Blasio
Strong

One New York

HURRICANE SANDY A STRONGER MORE RESILIENT NEW YORK

HUD FUNDING AWARD ONE NYC

REPORT PREPARATION

OCTOBER WINTER 2012 2012/2013

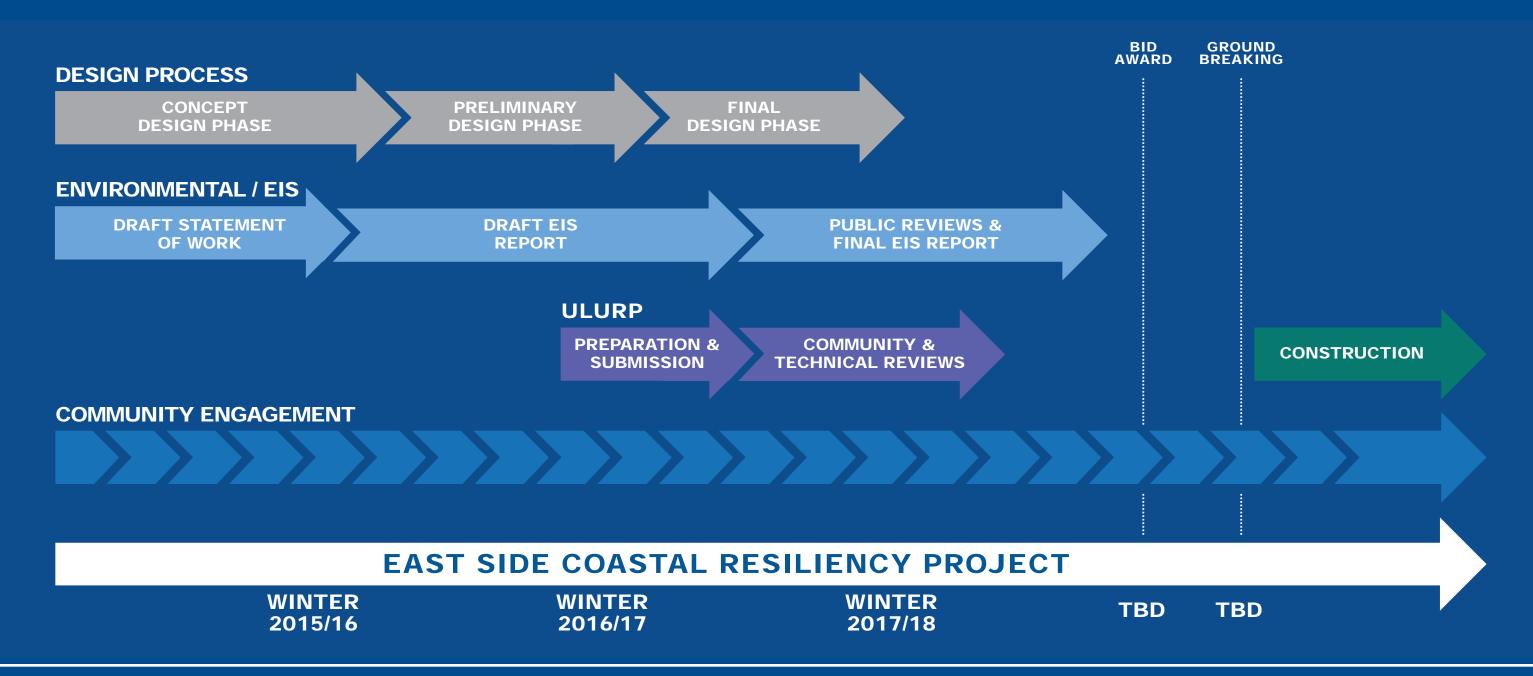
**REBUILD BY DESIGN COMPETITION** 

WINTER 2013/2014

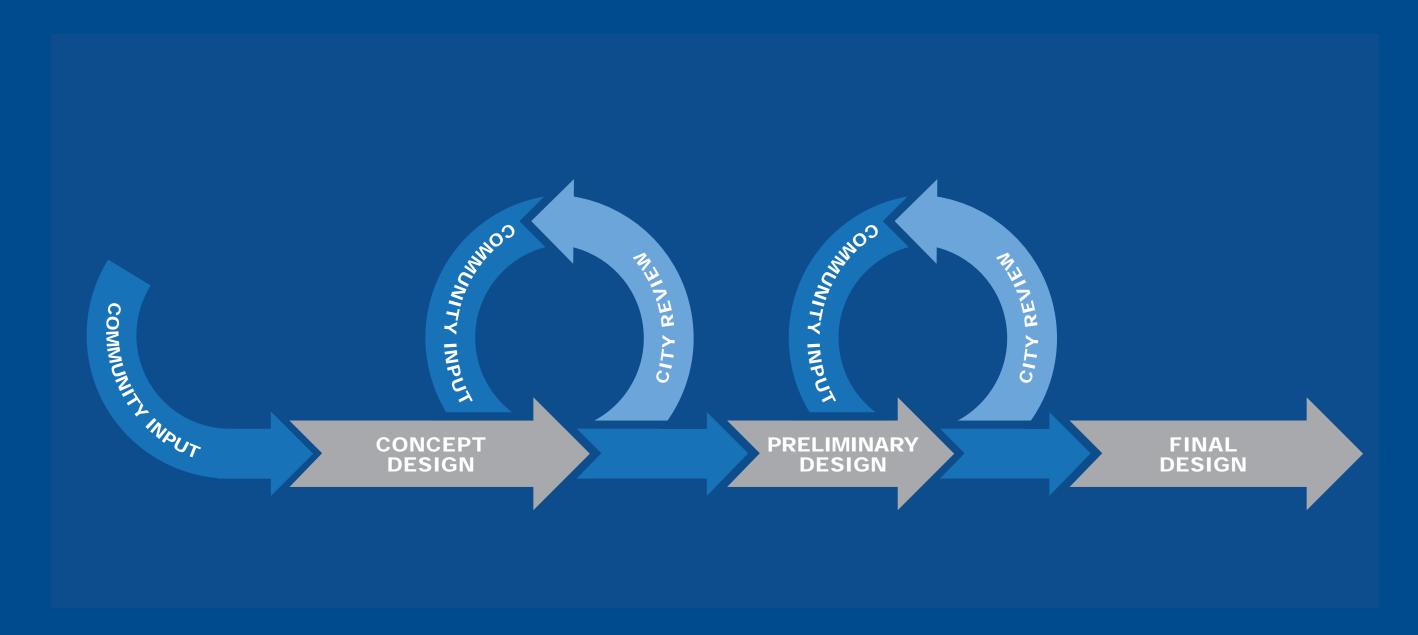
**ESCR PROJECT SCOPING** 

WINTER 2014/2015

#### Revised Project Schedule



**Iterative Design Process** 



2015 Community Engagement Recap

**ROUND 1** 

**ROUND 2** 

**ROUND 3** 

**ROUND 4** 

x2 Meetings

x3 Meetings

**x4 Meetings** 

**x2 Meetings** 



MARCH 19TH + 23RD



MAY 18TH, 28TH, 30TH



**JULY 28TH, 29TH, 30TH + SEPT. 10TH** 



**OCTOBER 6TH + 8TH** 

How do you use the waterfront?

Access and Flood Protection: What are the options?

How do we combine options?

**Initial Design Direction: Feedback and Discussion** 

**QUARTERLY TASK FORCE MEETINGS** 

2016 Community Engagement

CB3/CB6

GOUVERNEUR GARDENS EAST RIVER
HOUSING COOP

**RIIS HOUSING** 

**Joint Task Force Meetings** 

**Stakeholder Meeting** 

**Stakeholder Meeting** 

**Stakeholder Meeting** 



MAY 23 & SEPTEMBER 20

How is the overall project being developed in response to new design & technical constraints?



SEPTEMBER 15 OCTOBER 29

How does the Montgomery St. tie-back area integrate with Gouverneur Gardens and Pier 42?



SEPTEMBER 29 AUGUST 16

Update and input session on revised bridge alignment at Delancey St.



OCTOBER 11 SEPTEMBER 28

Update and input session on revised bridge alignment at E. 10th St.

**NYC.GOV/ESCR WEBSITE FOR PUBLIC INPUT** 

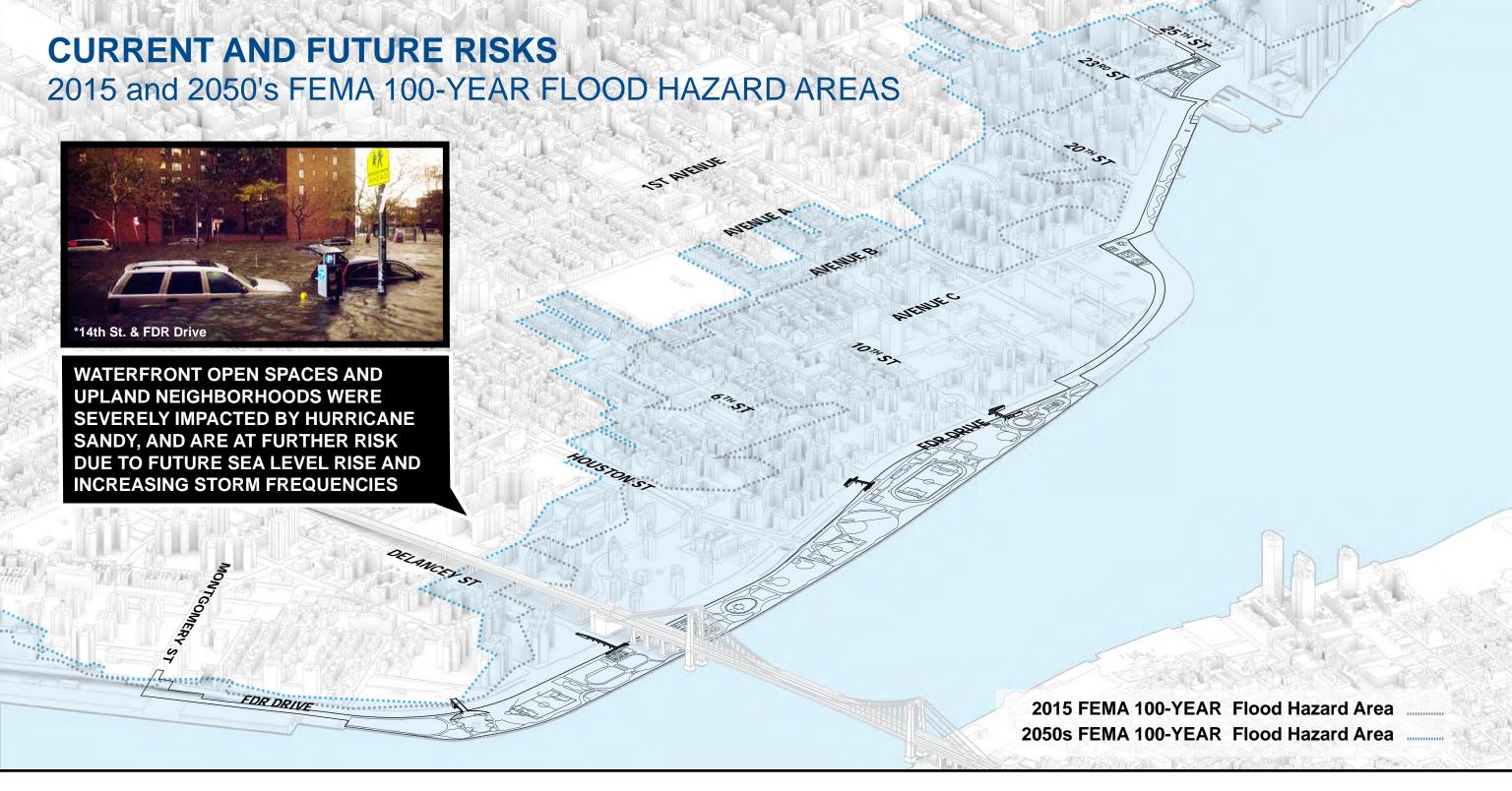
What have we been up to?

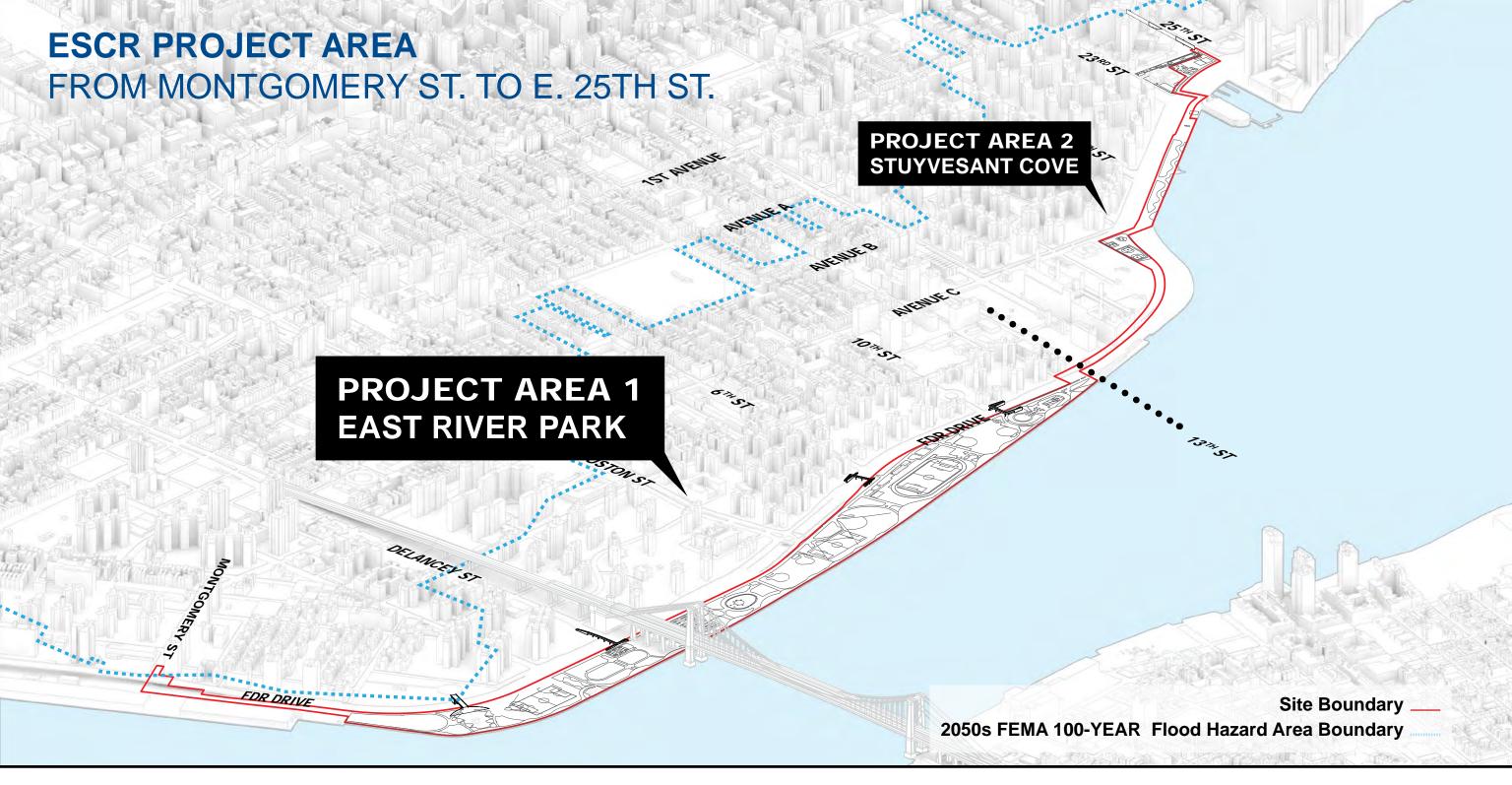
#### Since Fall/Winter 2015:

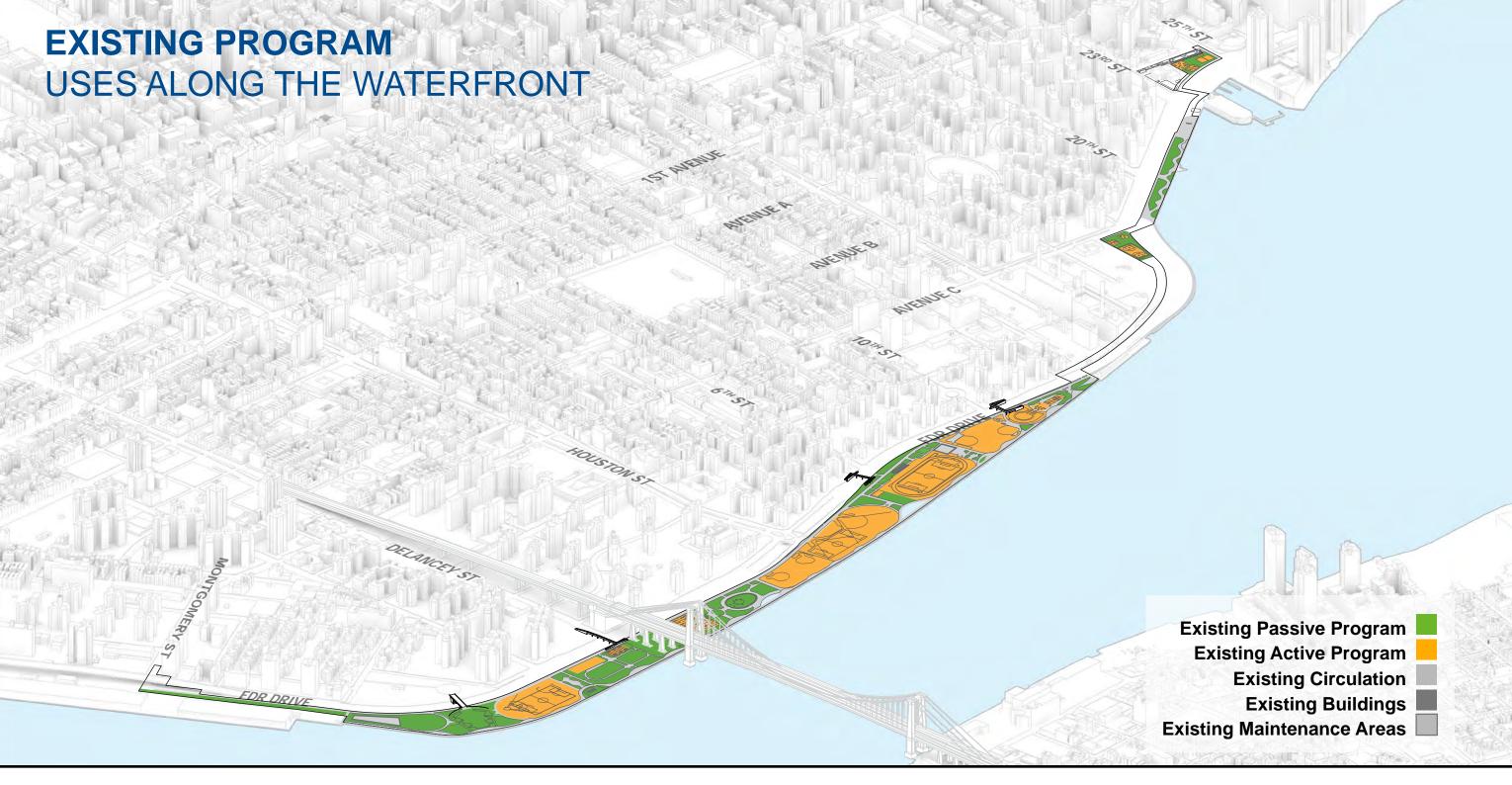
- Procuring final design team
- Addressing comments on Draft Scope of Work
- Evaluating Alternatives
- Developing draft Environmental Impact Statement (EIS) and permit applications
- Met with Public Design Commission regarding conceptual design
- Refining concept design based on:
  - -Community input
  - -Agency requirements
  - -Regulatory concerns
  - -Technical constraints
  - -New inputs and considerations

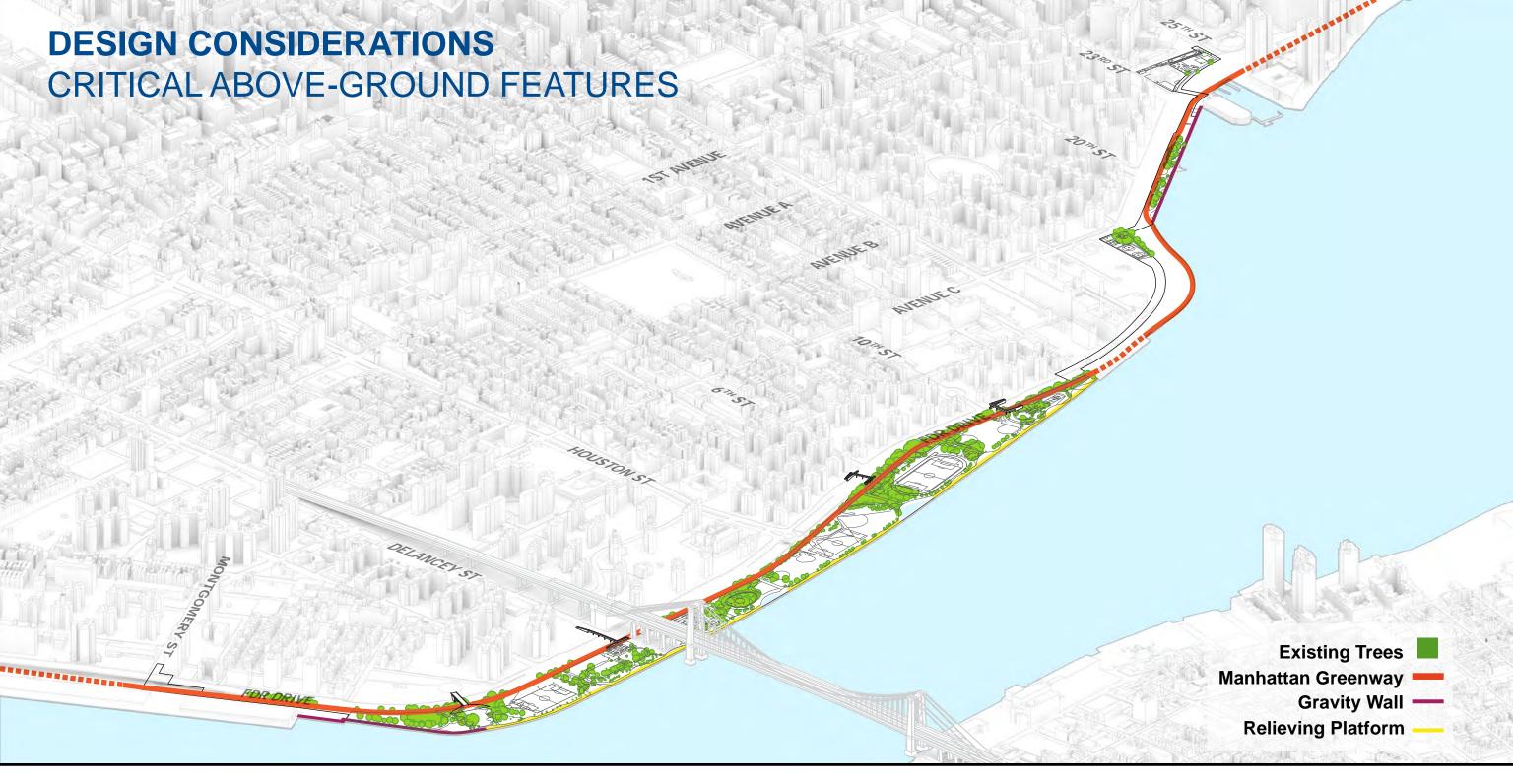


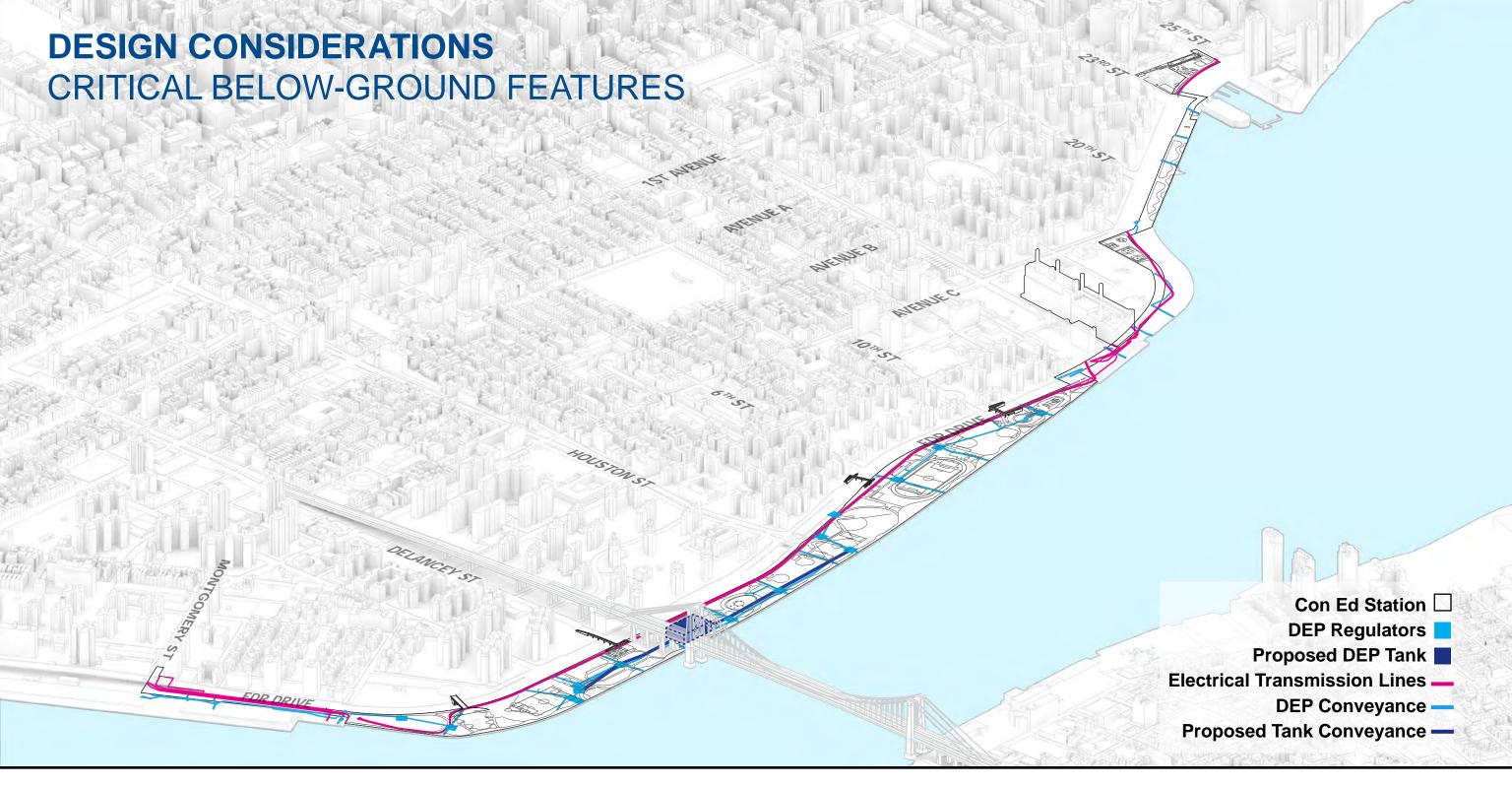
- 1. Project Status
- 2. Project Area 1 Inputs and Considerations
- 3. Concept Design Update
- 4. Next Steps/Discussion

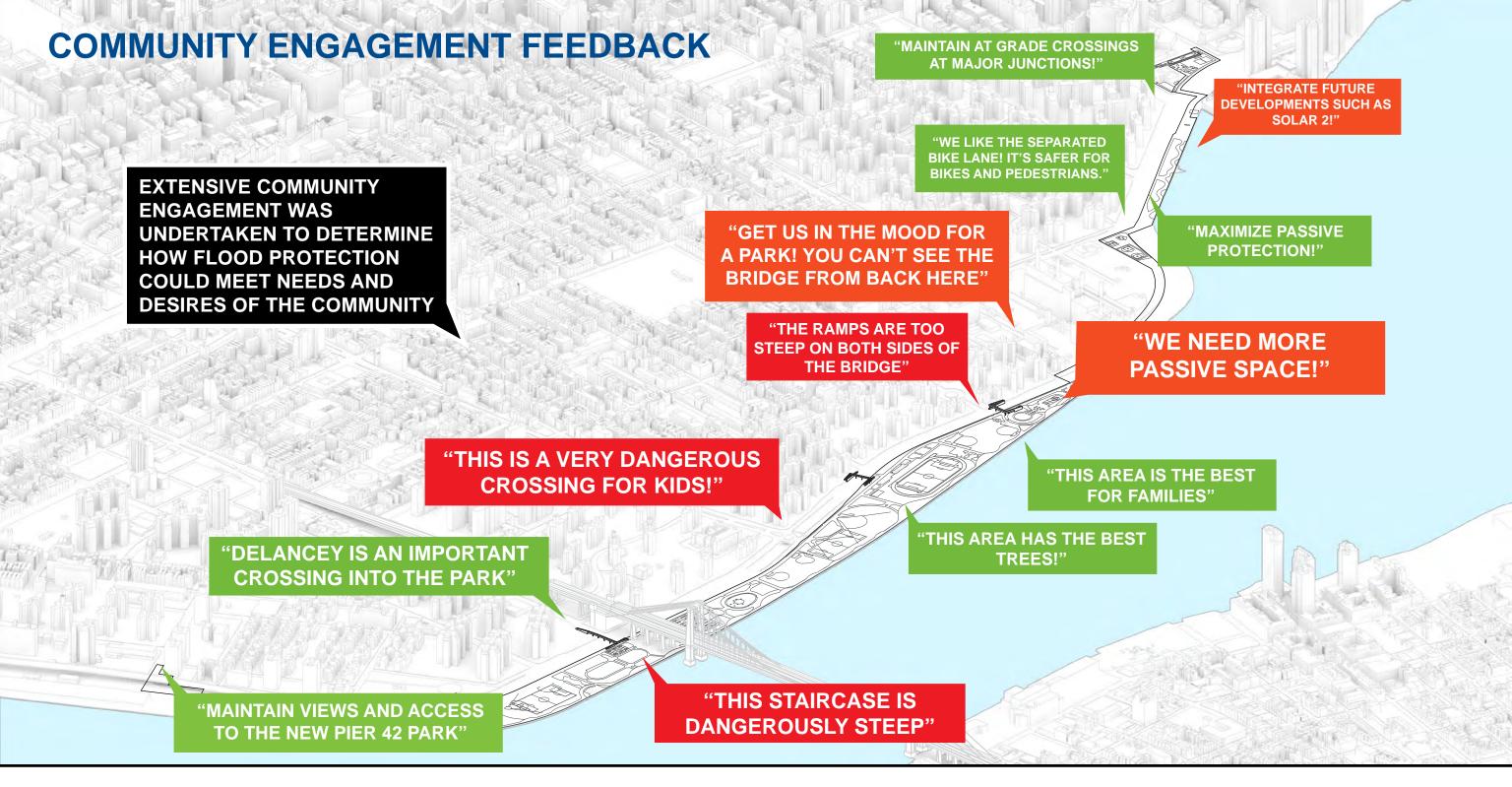




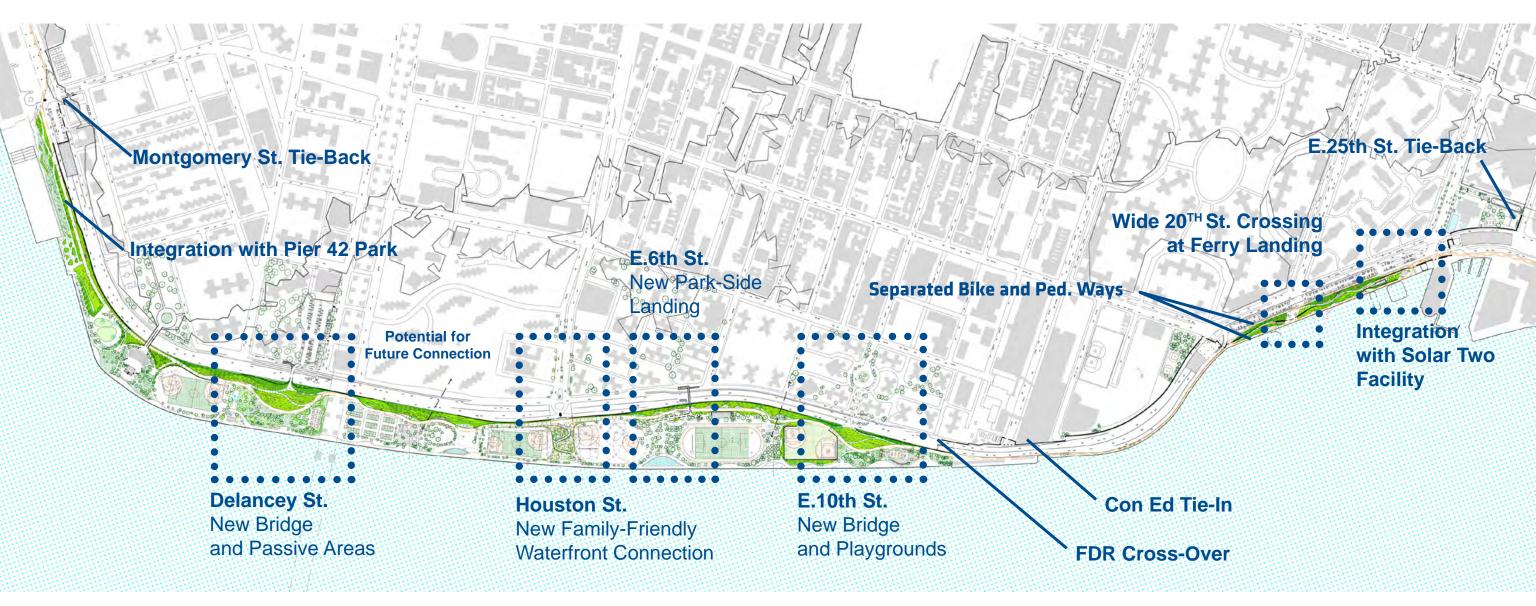








#### WHERE WE LEFT OFF - FALL 2015 INITIAL DESIGN DIRECTION



-FLOOD PROTECTION TYPICALLY +8'-9' ABOVE EXISTING GRADE

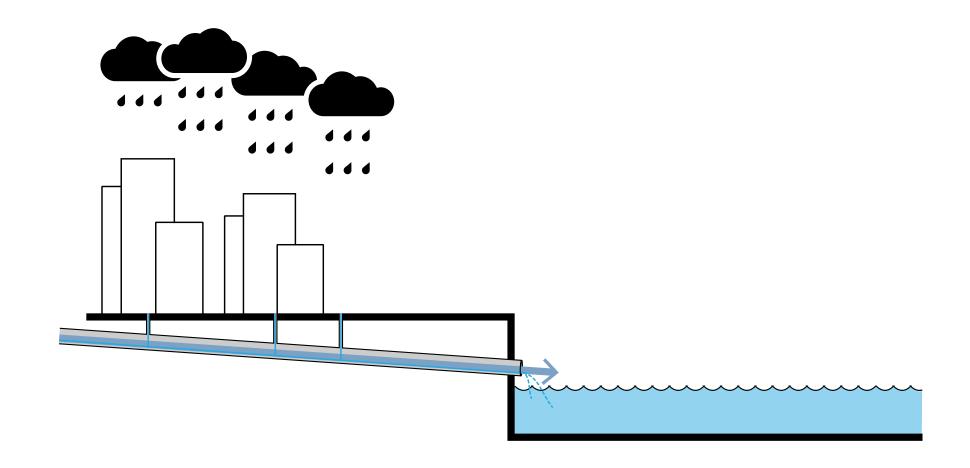




#### **ADDITIONAL DESIGN PARAMETERS**

**EXPAND AVAILABLE** PROGRAMMING BY CREATING **INCORPORATE A NEW STORAGE TANK** MORE FLEXIBLE, CASUAL, IN EAST RIVER PARK TO MANAGE **MULTI-USE AREAS OF PARK COMBINED SEWER OVERFLOW** Y 大多多为后上十八三新花 4000 PARK RESILIENCY **INTEGRATE CON-ED DIVERSIFY PROGRAM STORAGE TANK INCORPORATE MORE HOLISTIC INCORPORATE CRITICAL CON-RESILIENCE OF WATERFRONT ED TRANSMISSION LINES,** PARKS AND OPEN SPACES WHICH CARRY 16% OF NYC'S **ELECTRICITY** 

# **DESIGN CONSIDERATIONS**DRAINAGE

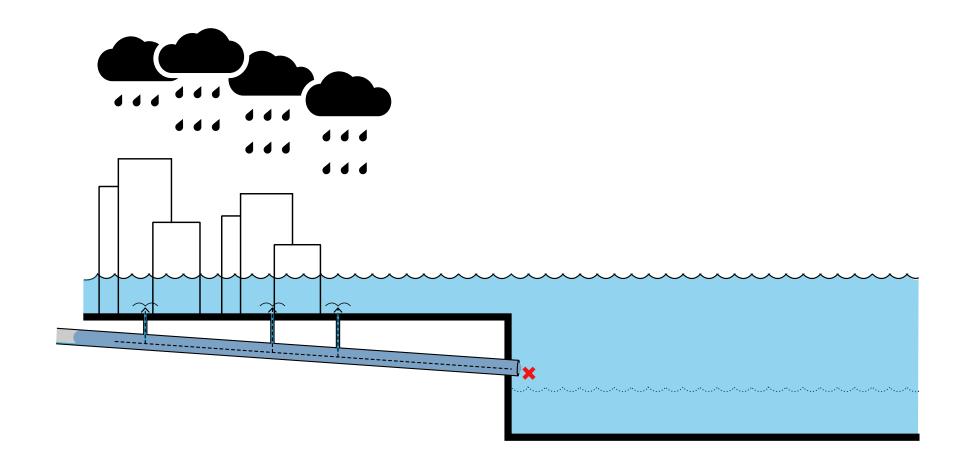


#### **CURRENT CONDITIONS:**

**DURING A HEAVY PRECIPITATION EVENT** 



# **DESIGN CONSIDERATIONS**DRAINAGE

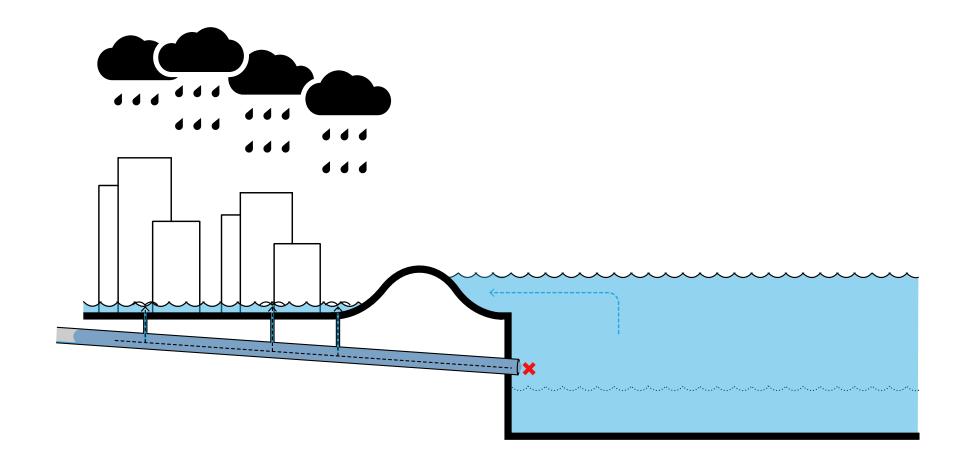


#### **STORM EVENT WITHOUT COASTAL PROTECTION:**

POTENTIAL FOR FLOODING FROM BOTH STORM SURGE AND PRECIPITATION



### **DESIGN CONSIDERATIONS**DRAINAGE



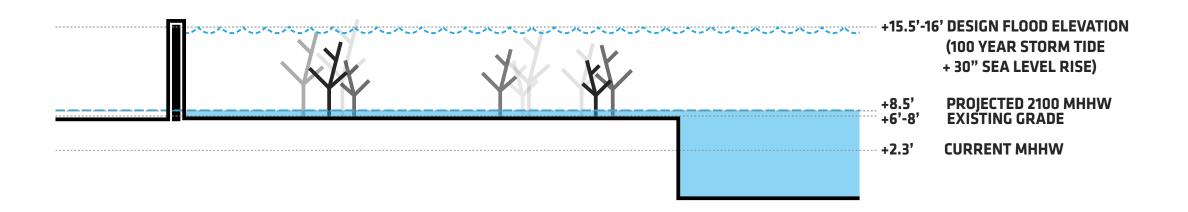
**STORM EVENT WITH COASTAL PROTECTION:** 

INLAND FLOODING THAT NEEDS TO BE MANAGED: EVALUATING BOTH PUMPING AND STORAGE ALTERNATIVES



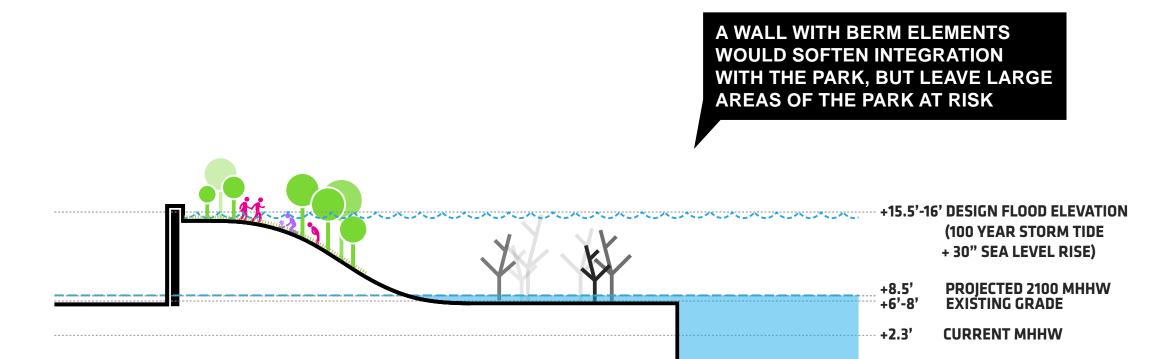
### EAST RIVER PARK BASELINE FLOOD PROTECTION

A FLOODWALL ALONG THE BACK EDGE OF THE PARK PROTECTS THE CITY, BUT LEAVES THE PARK OPEN TO DAMAGE FROM FUTURE SEA LEVEL RISE AND HIGHER FREQUENCY STORM EVENTS



\*MHHW: Mean Higher High Water

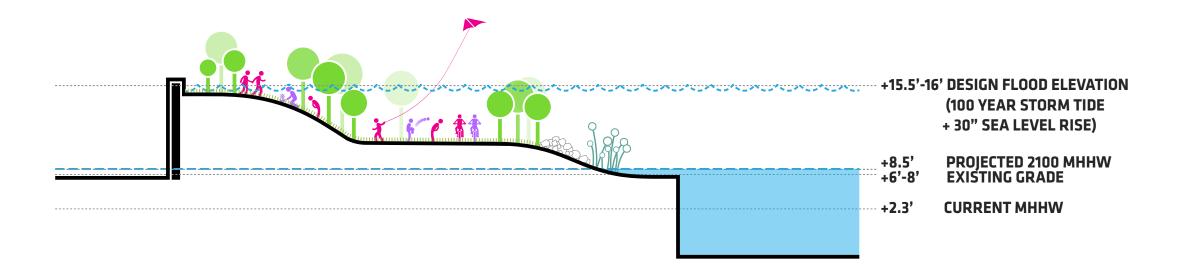
### **INTEGRATED FLOOD PROTECTION**FALL 2015 CONCEPT



\*MHHW: Mean Higher High Water



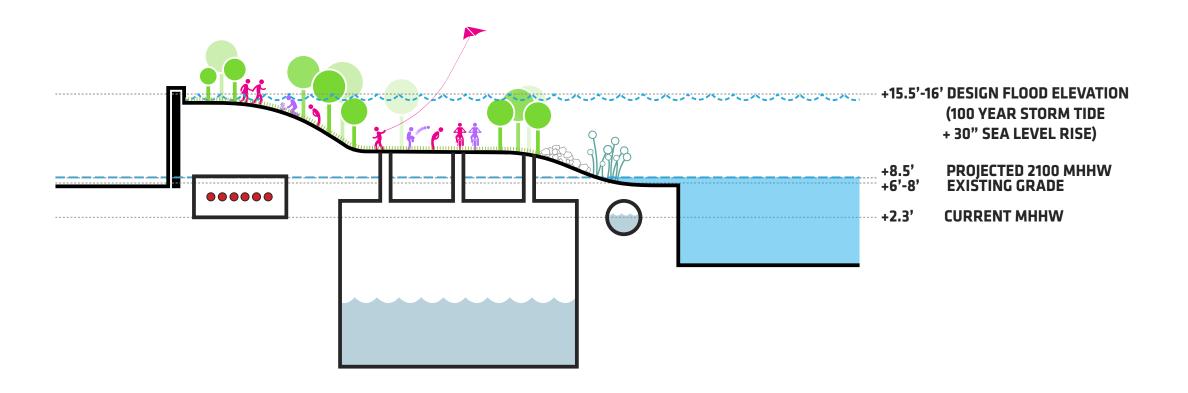
INTEGRATING AND RAISING MORE AREAS OF THE PARK WOULD INCREASE OPEN SPACE RESILIENCY INTO THE FUTURE



\*MHHW: Mean Higher High Water

#### **SUB-SURFACE INFRASTRUCTURE**

NEW SUB-SURFACE
INFRASTRUCTURE ACCOMODATED
BY INCREASED LIMIT OF WORK



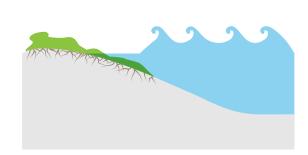
\*MHHW: Mean Higher High Water

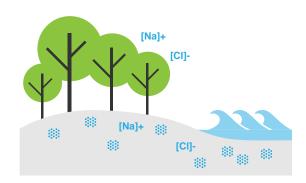
#### **CONSIDERATION FOR WATERFRONT PARKLAND**

EXPECT INUNDATION. MINIMIZE
INUNDATION DURATION FOR
TREES, GARDENS, AND HIGH VALUE
& SLOW GROWING PLANTINGS

SELECT PLANTS TOLERANT OF SALT SPRAY + ENSURE SOILS FACILITATE FAST DRAINAGE TO PREVENT EXTENDED SALT BUILD-UP







WIND

**INUNDATION** 

WAVE ACTION + EROSION

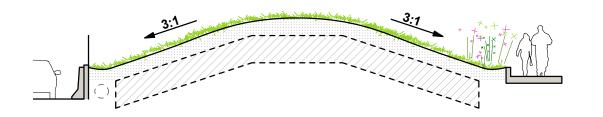
**SALINITY** 

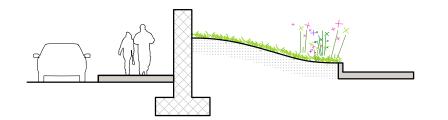
FAST GROWING TREES PROVIDE QUICK SHADE, BUT TEND TO BE WEAK-WOODED. SLOW GROWING TREES HAVE STRENGTH BUT DELAY SHADE INSTALL VIGOROUS, LOW, DENSE, AND FIBROUS ROOTED PLANTS AT WATER'S EDGE & ON SLOPES

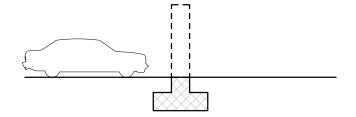
- 1. Project Status
- 2. Project Area 1 Inputs and Considerations
- 3. Concept Design Update
- 4. Next Steps/Discussion

#### **DESIGN COMPONENTS**

#### FLOOD MITIGATION



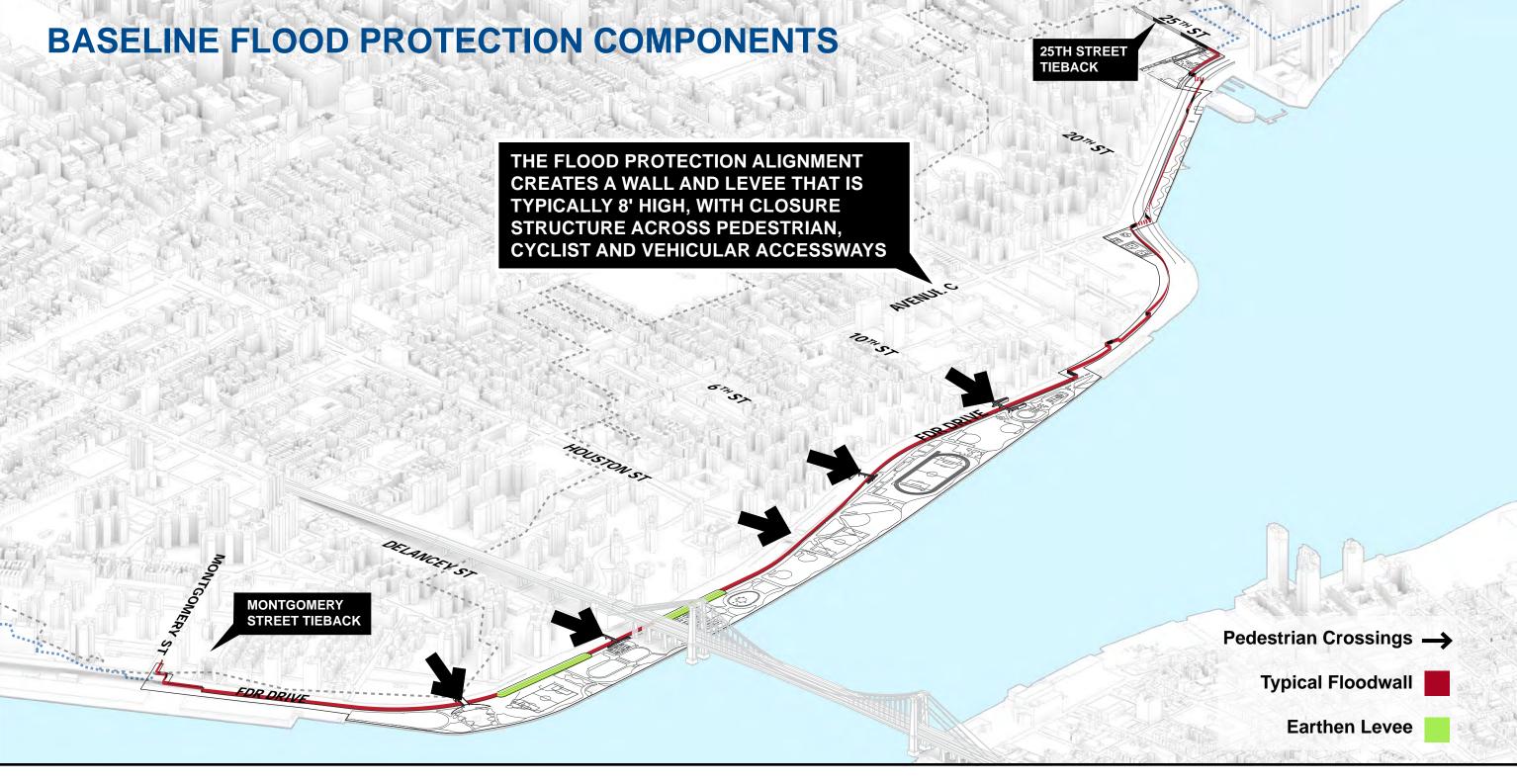


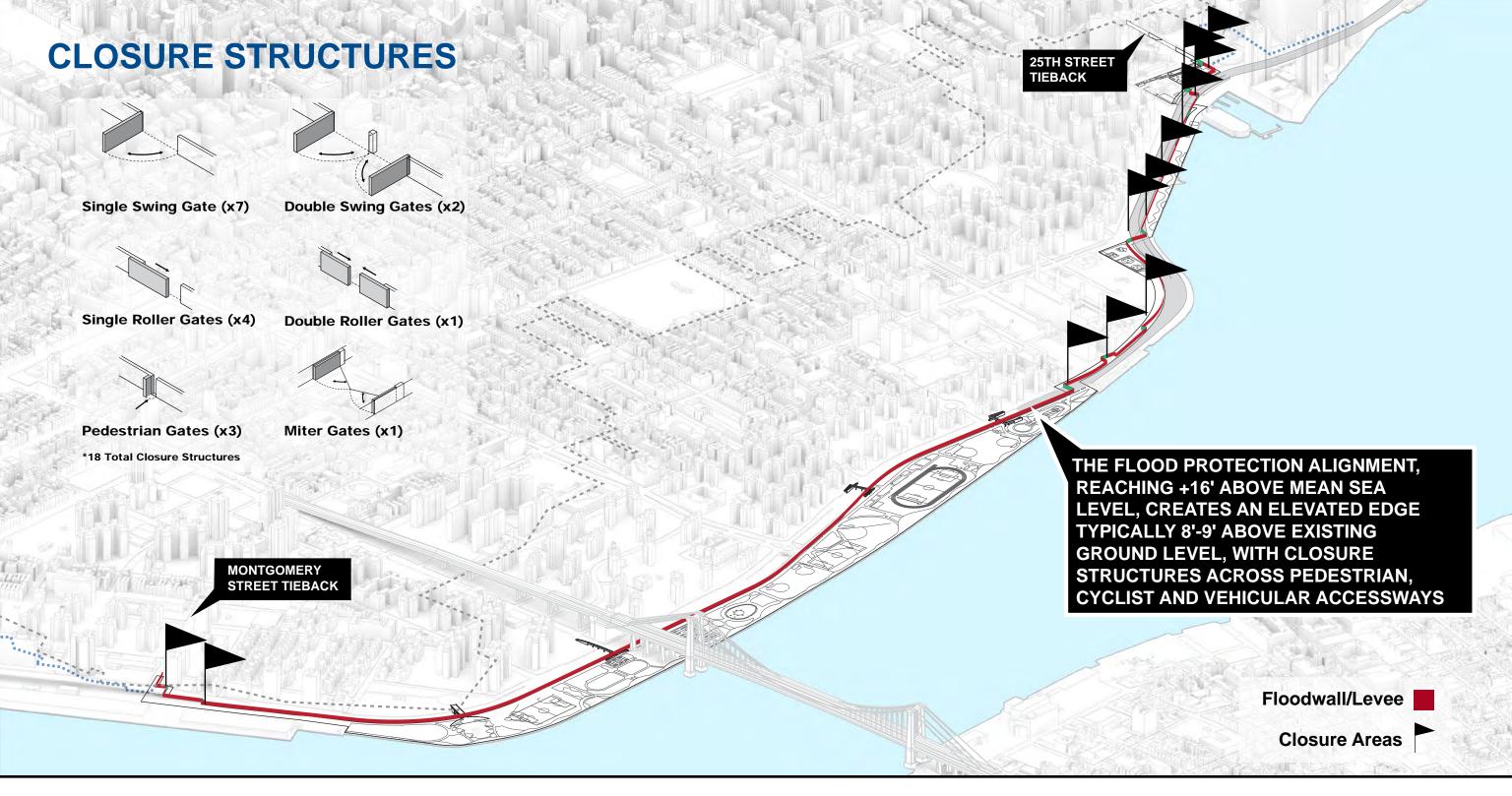


**BERM / LEVEE** 

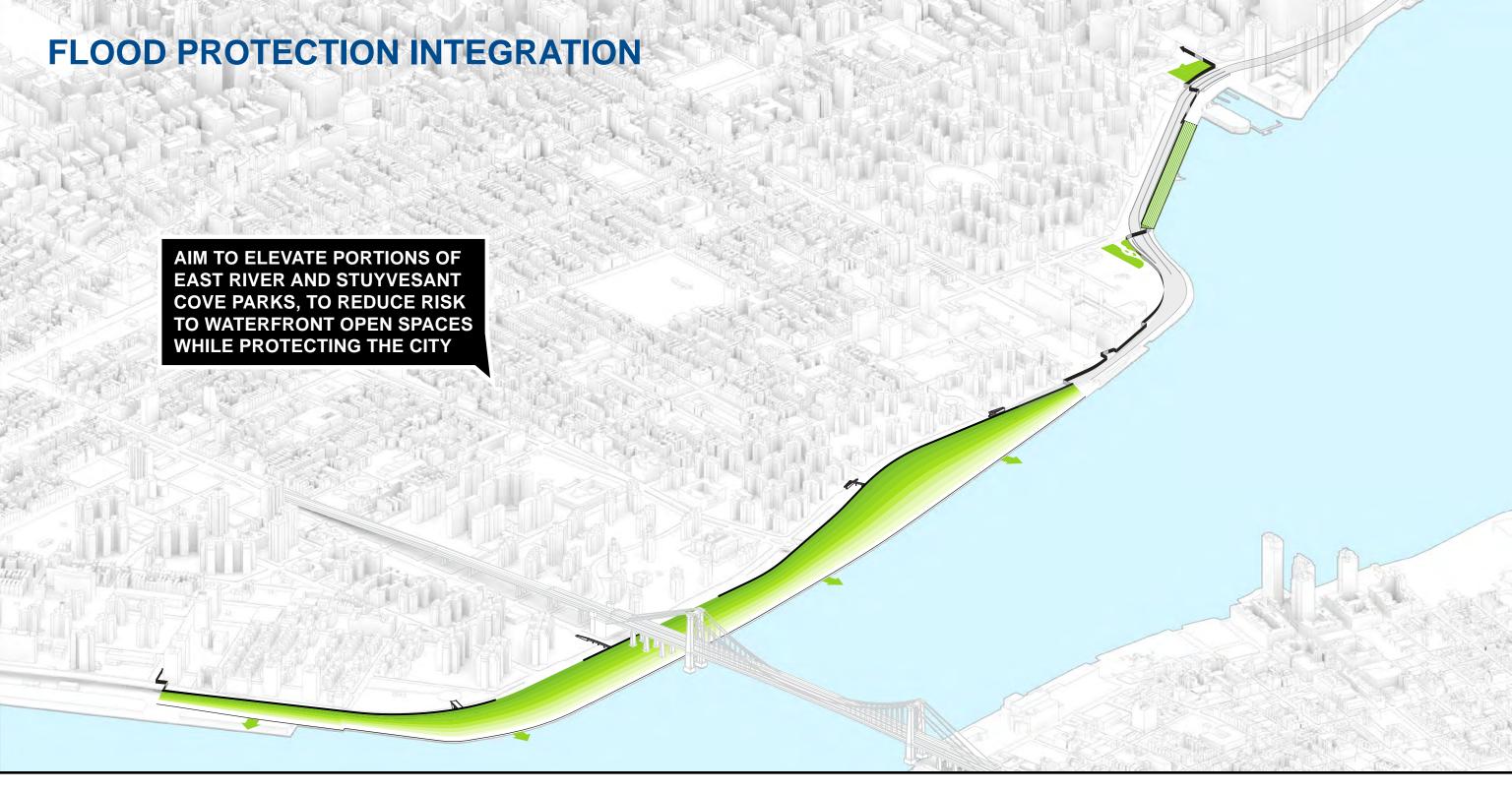
**FLOODWALL** 

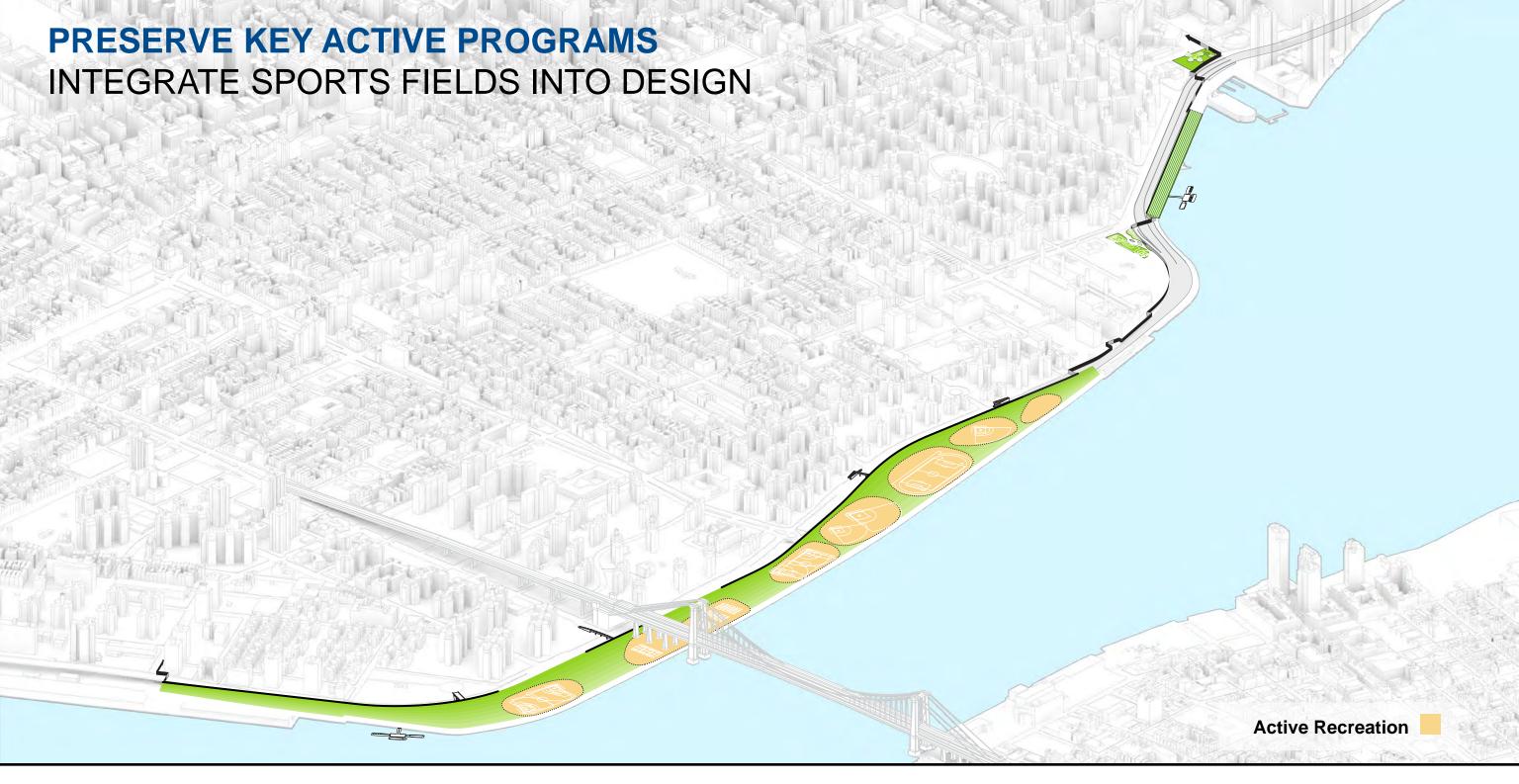
**CLOSURE STRUCTURE** 

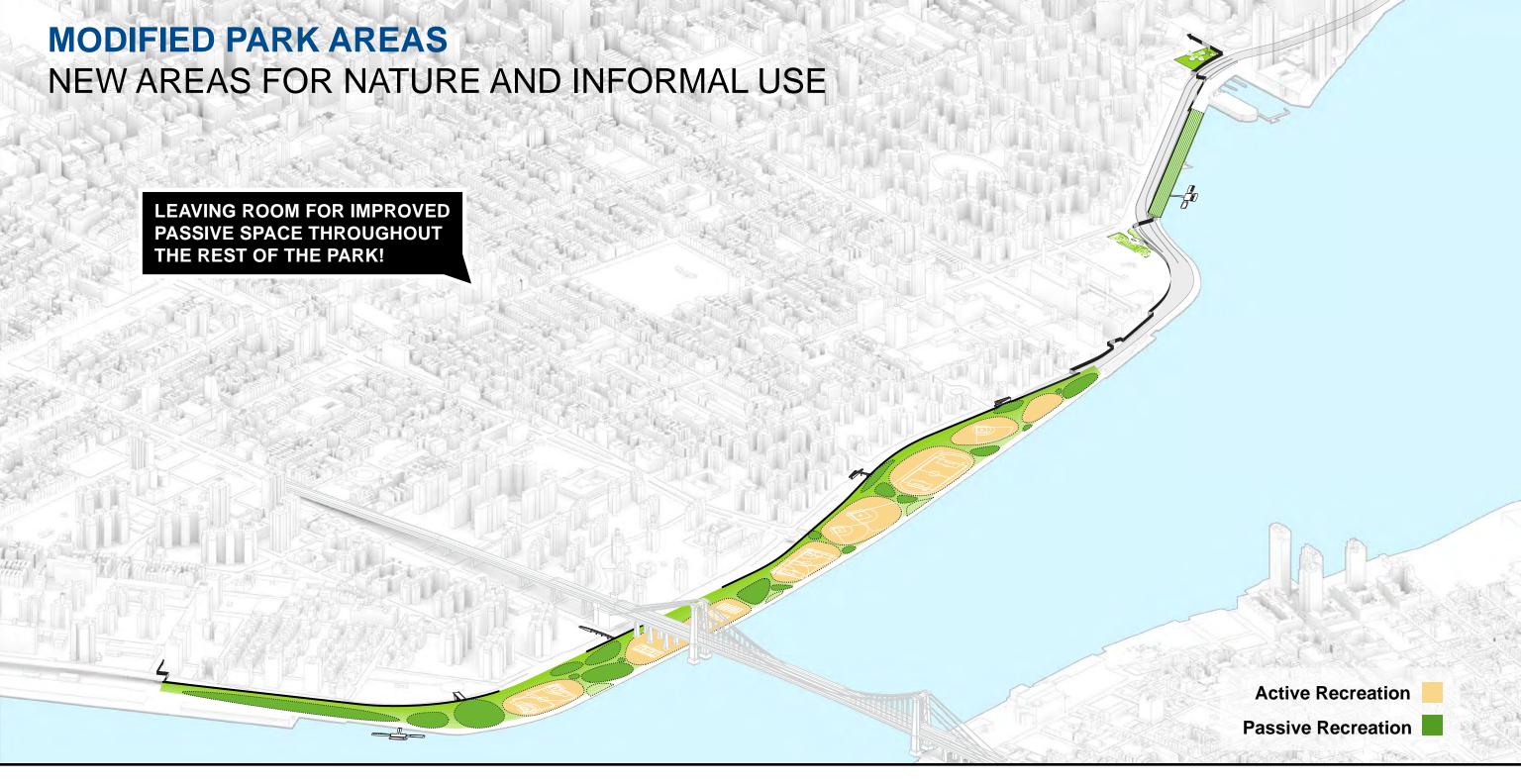


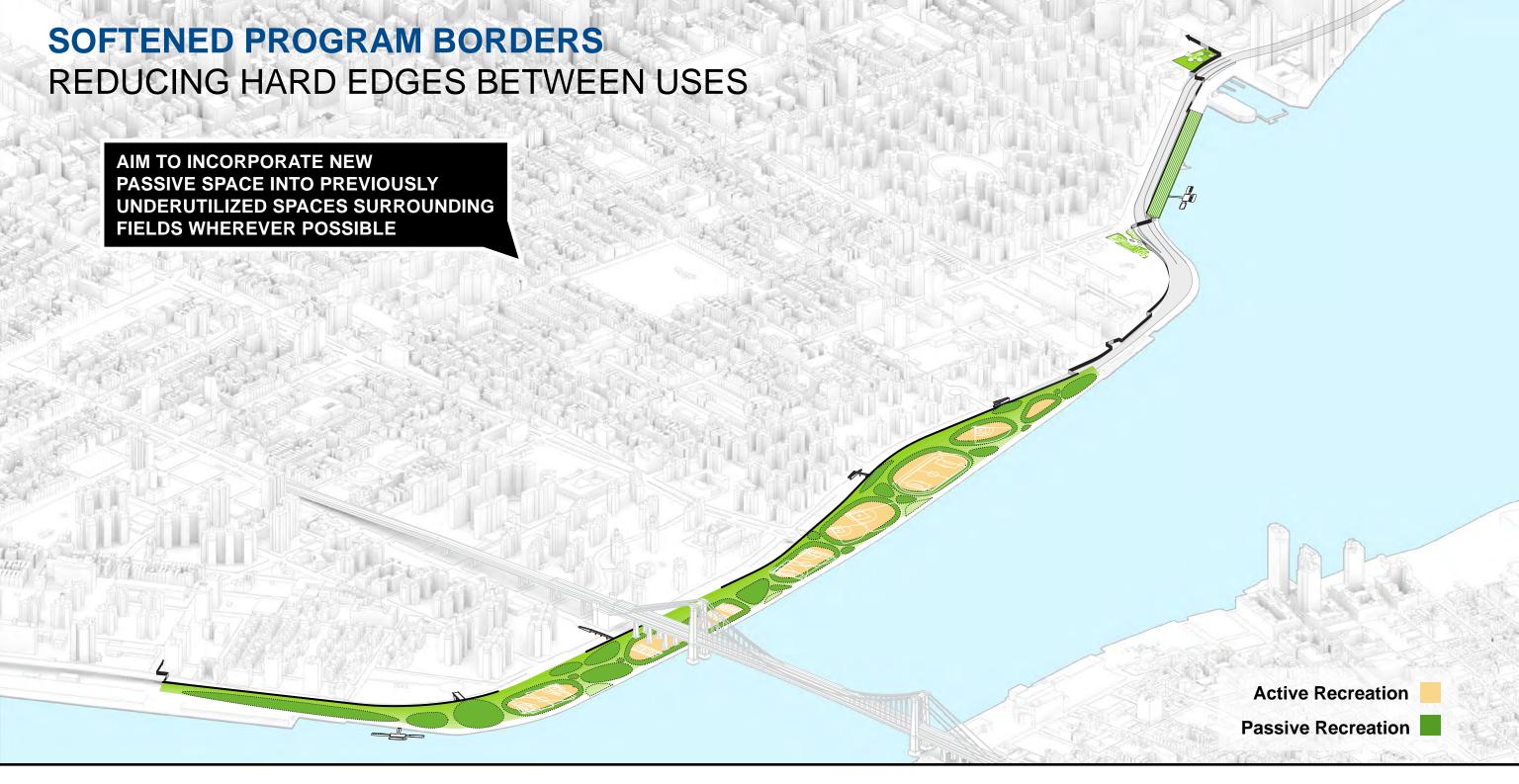


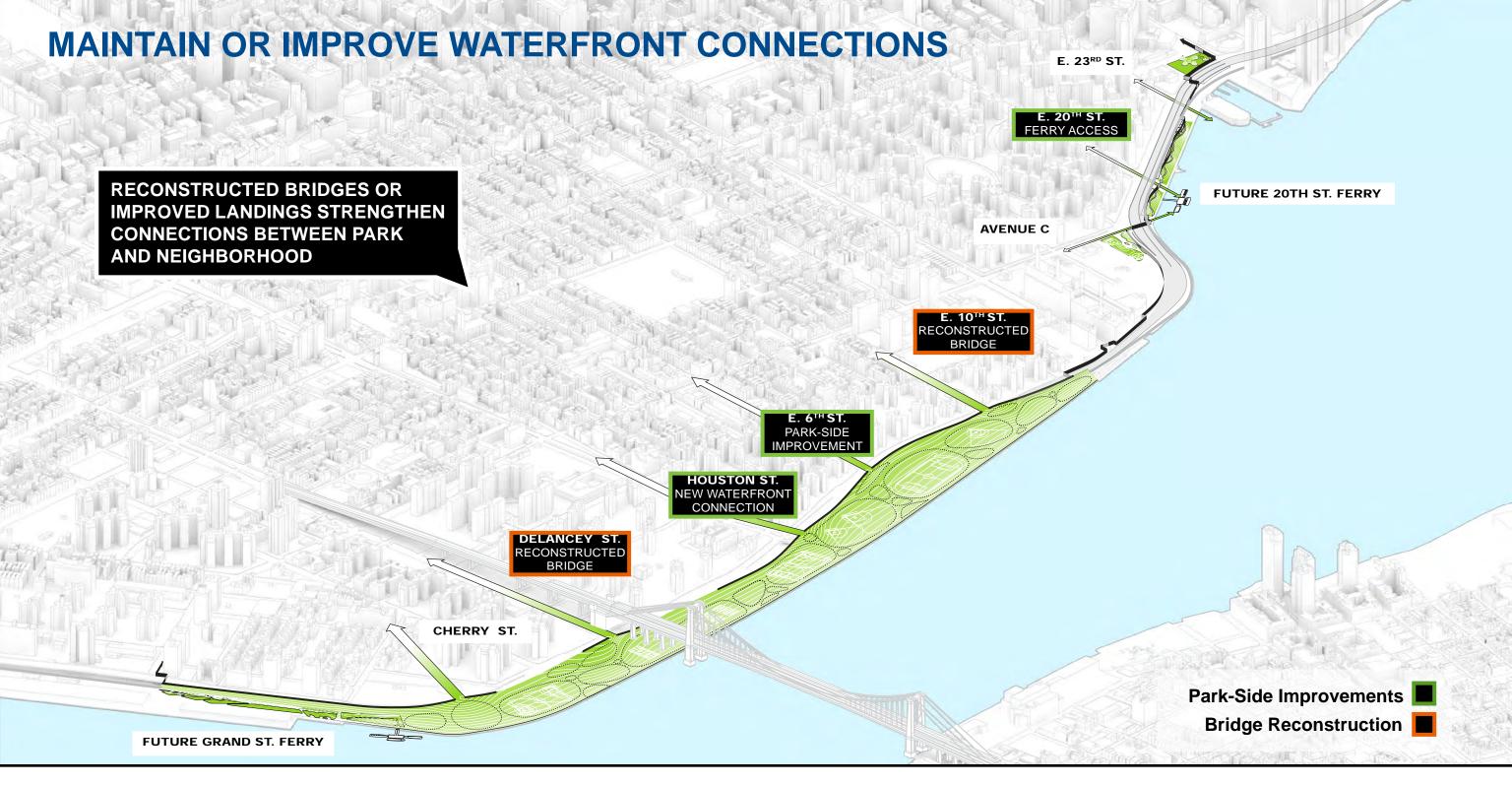




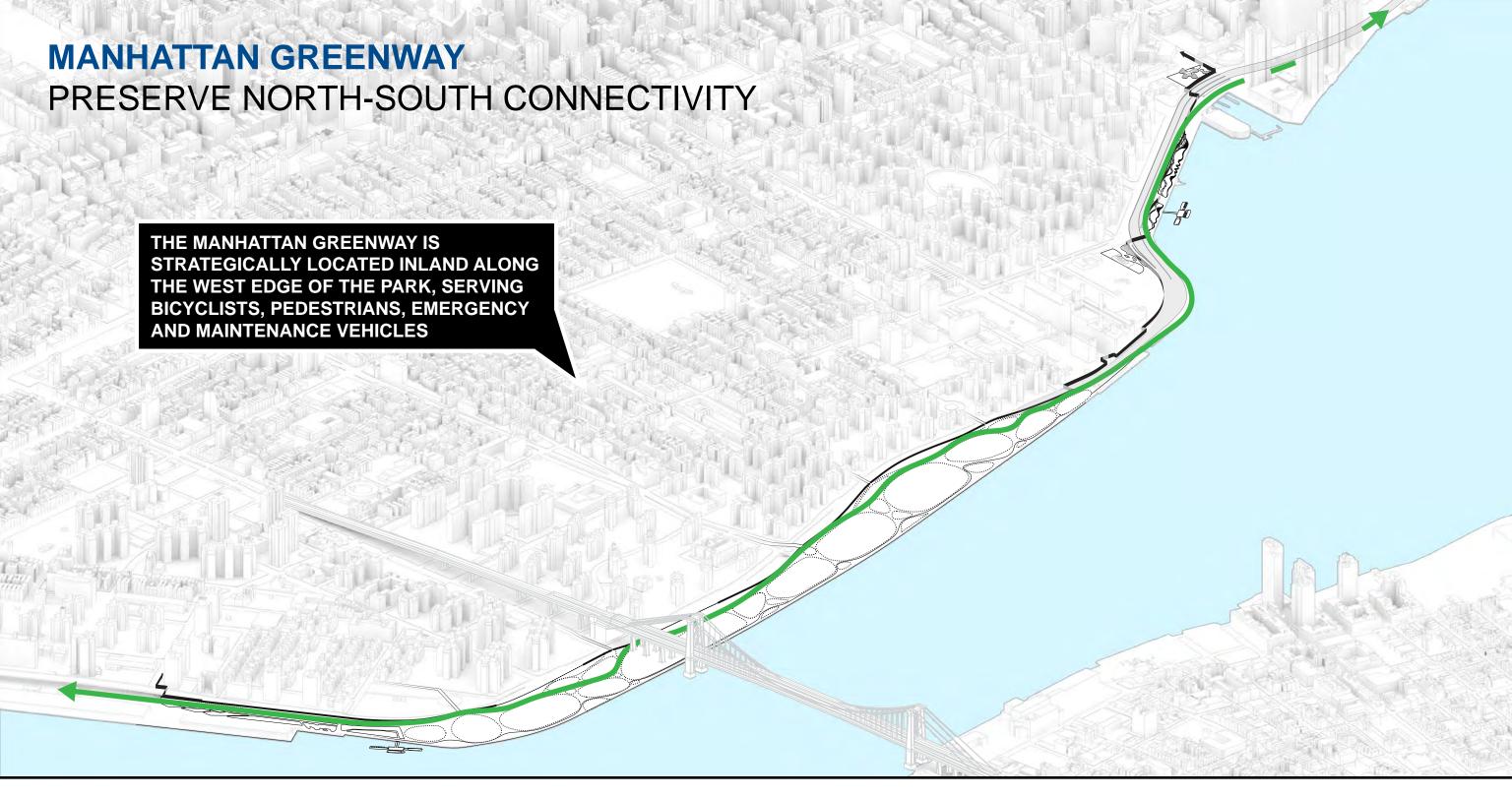


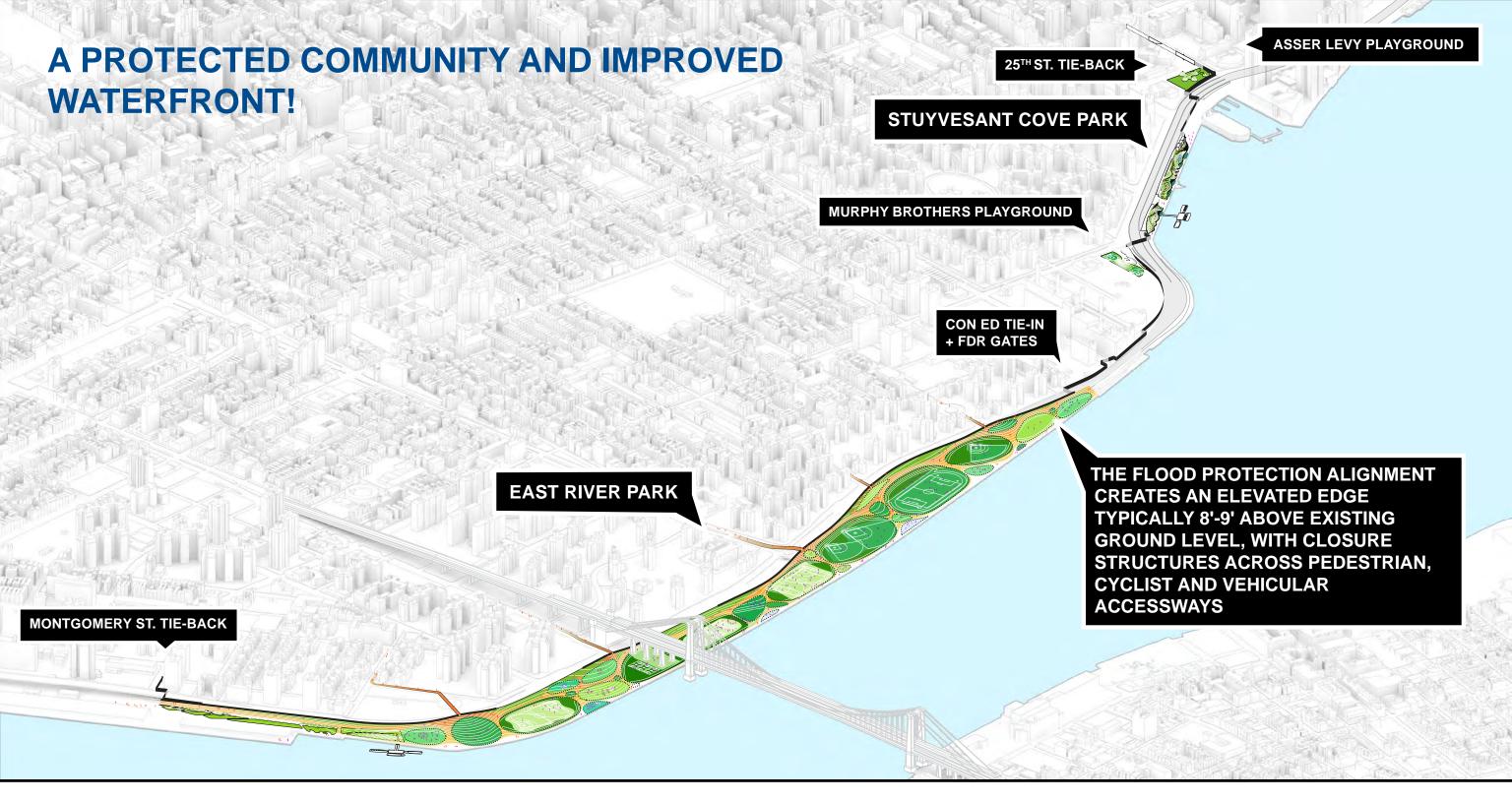


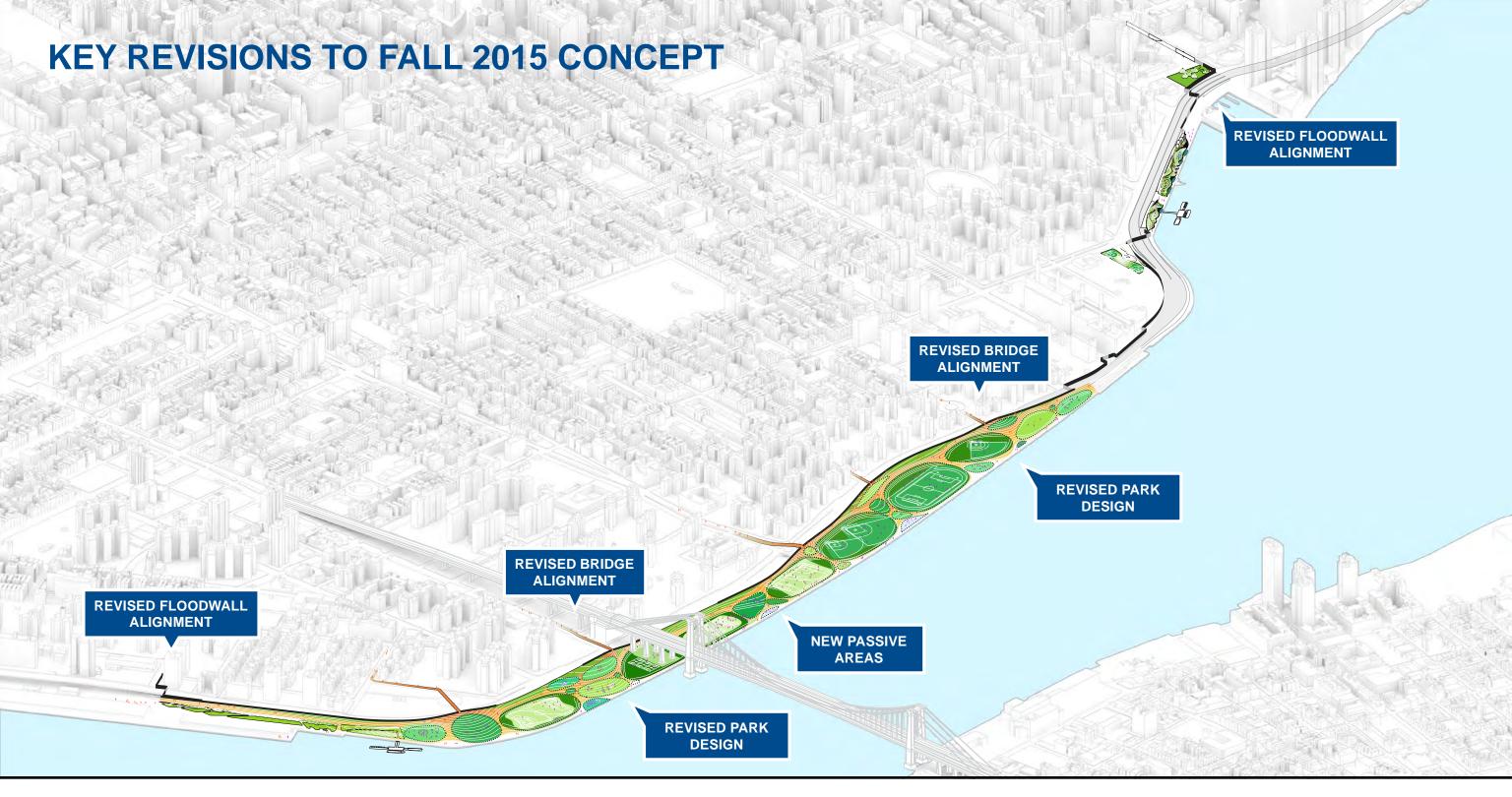












# **EXISTING CONDITION**PROJECT AREA 1

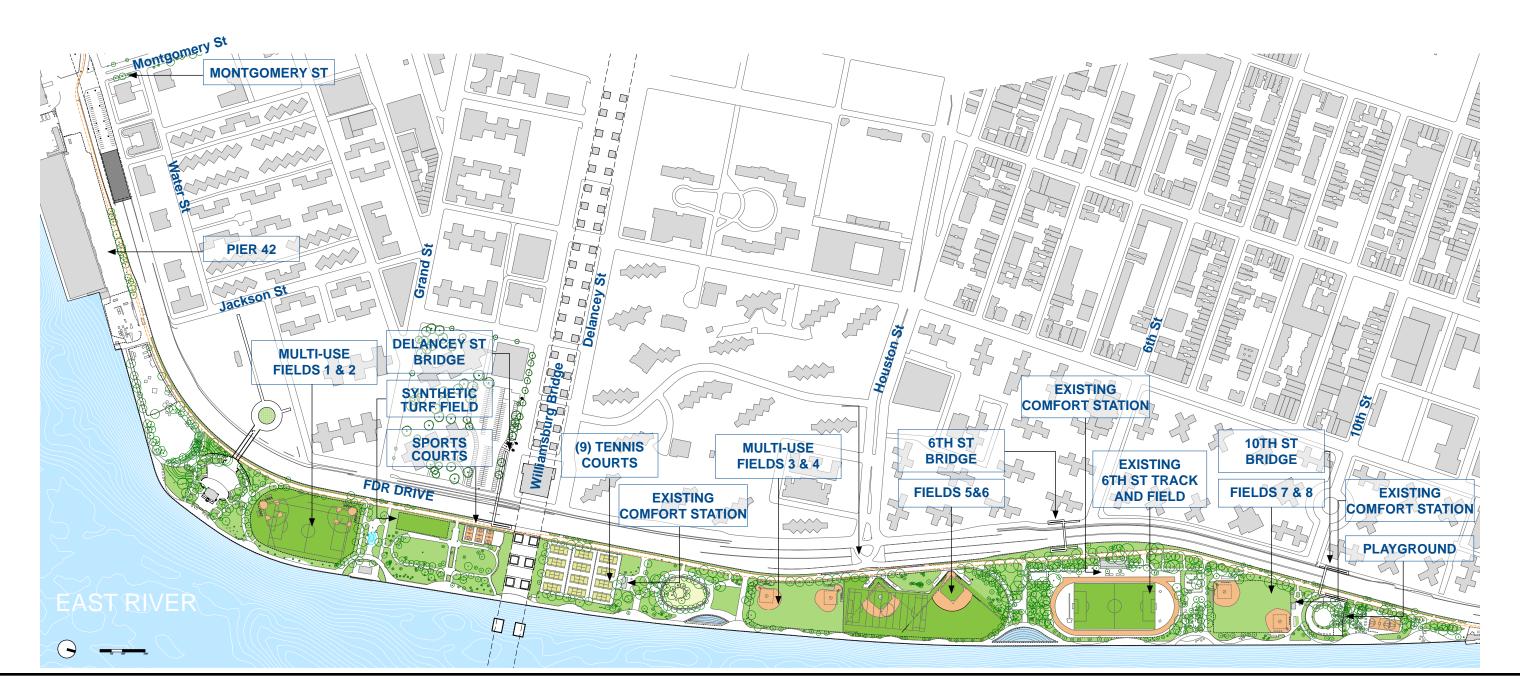
#### LEGEND

SPORTS FIELD - SYNTHETIC TURF

EXISTING TREES

GRASSED / PLANTED AREA





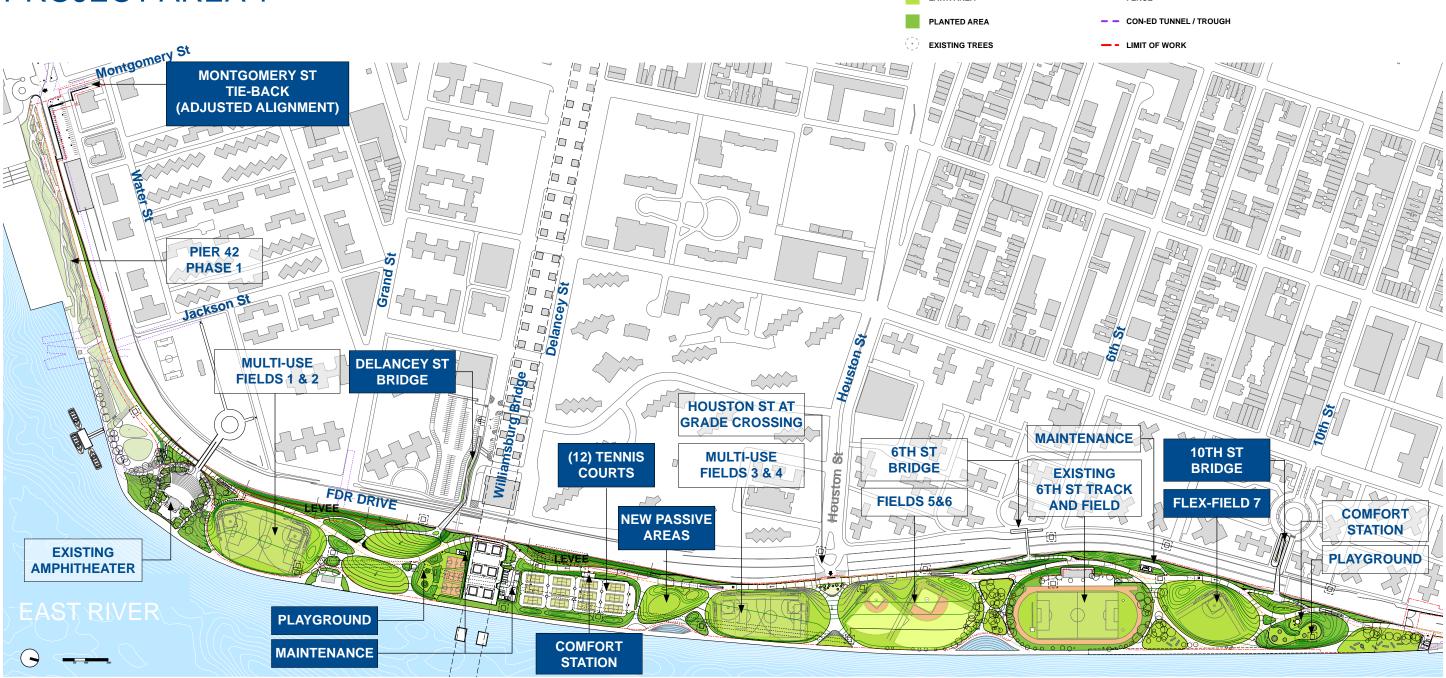


### **DRAFT - FOR DISCUSSION PURPOSES ONLY**

SPORTS FIELD - SYNTHETIC TURF

LEGEND

# **REVISED CONCEPT PLAN**PROJECT AREA 1




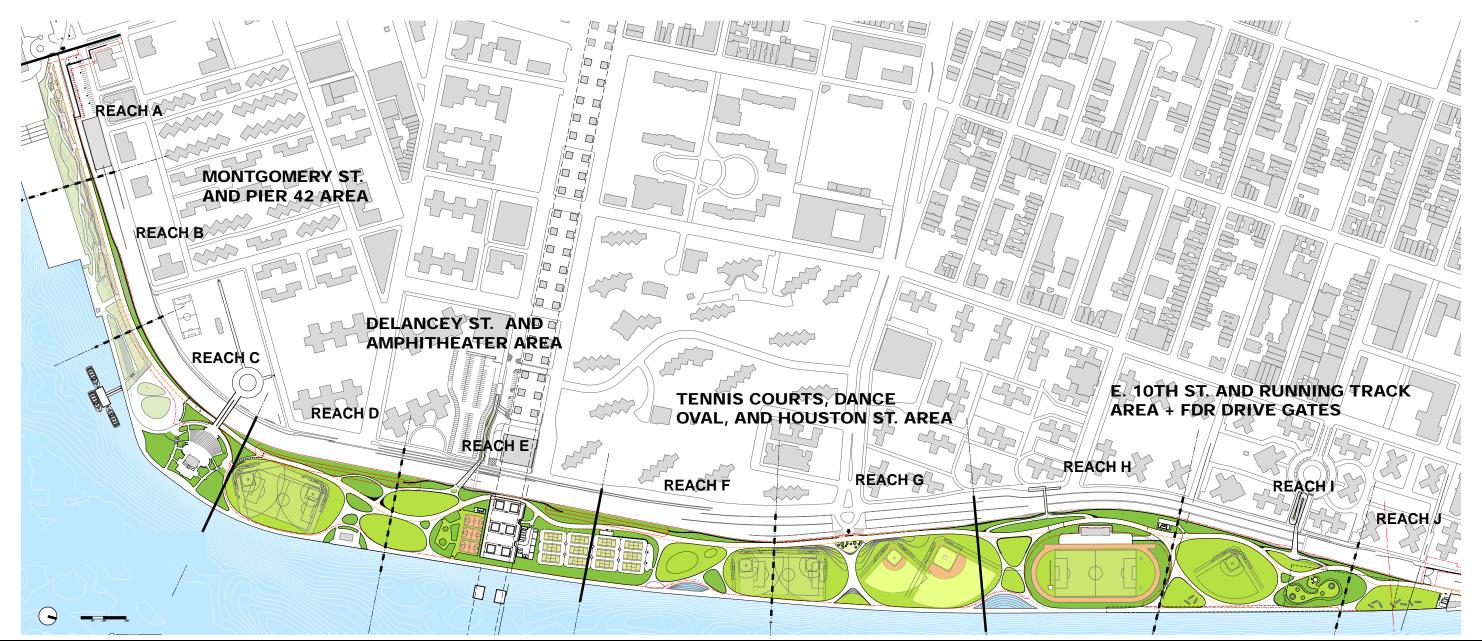


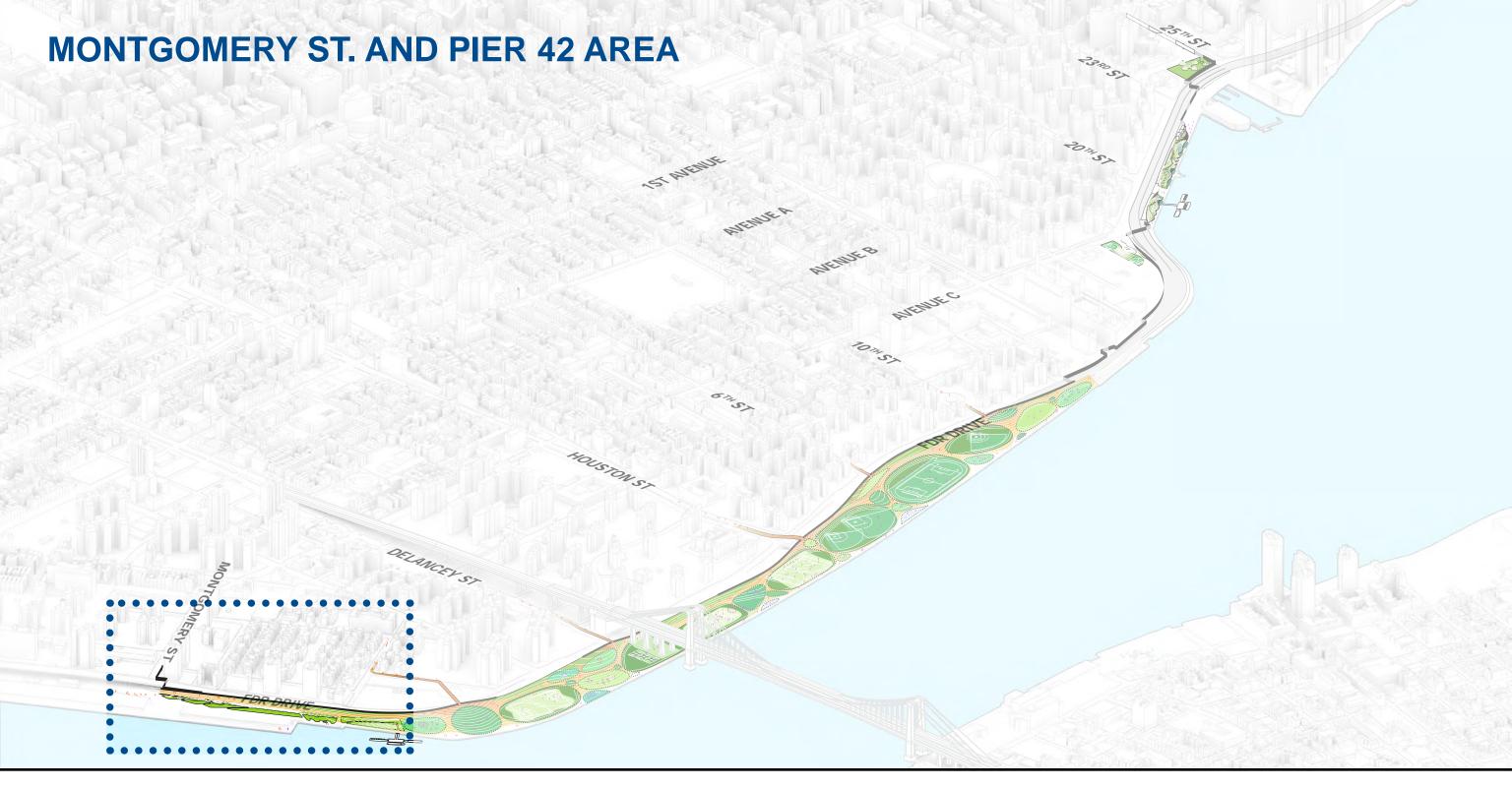
REGULATORS

### **DRAFT - FOR DISCUSSION PURPOSES ONLY**

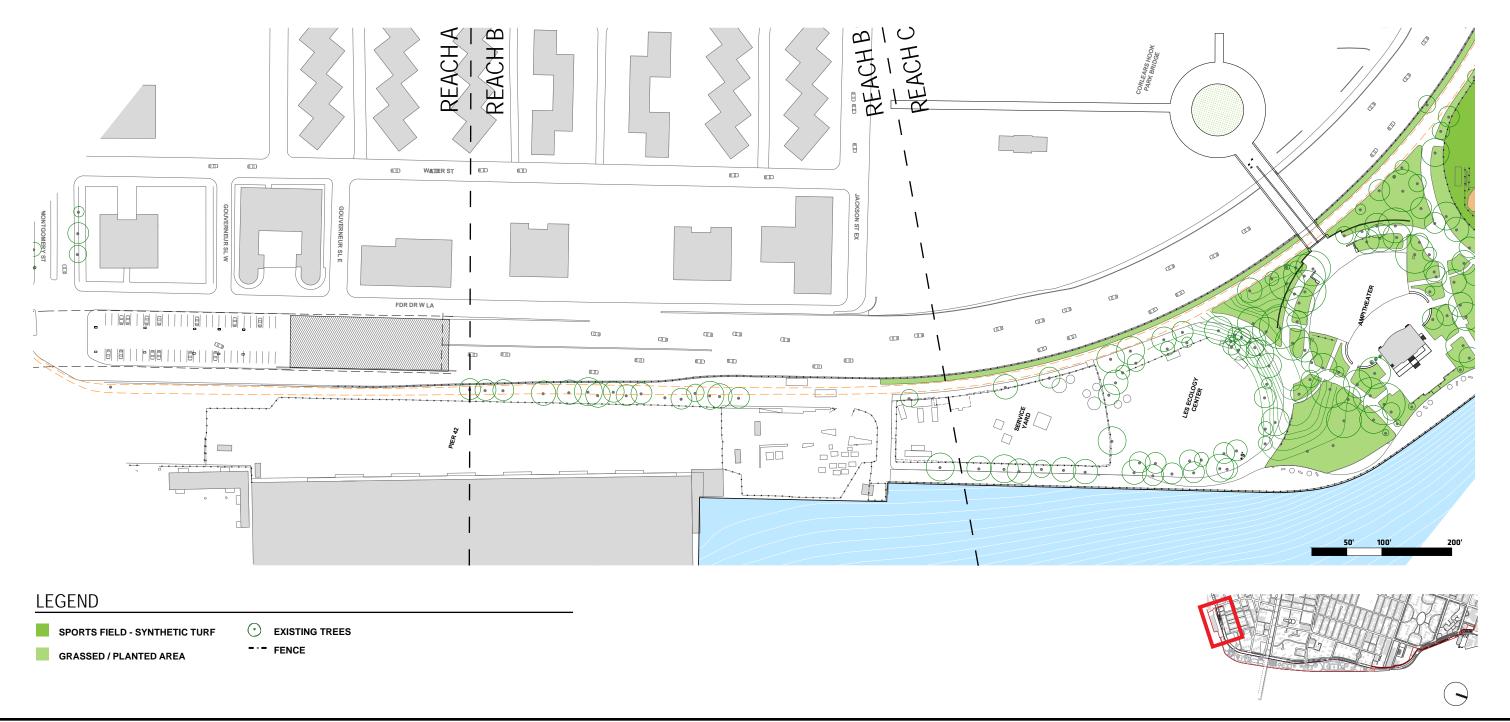
# REVISED CONCEPT PLAN PROJECT AREA 1



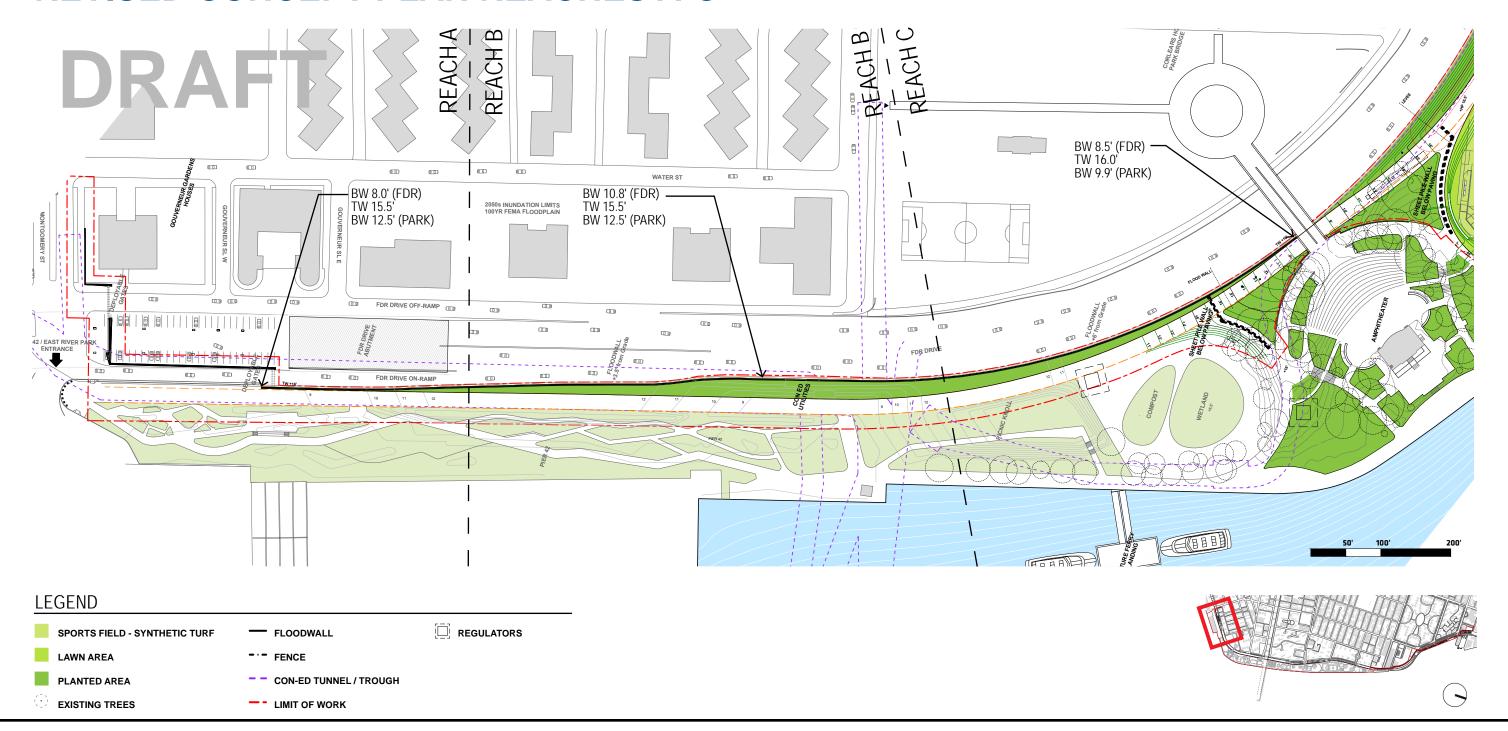




### **EXISTING CONDITION REACHES A-C**



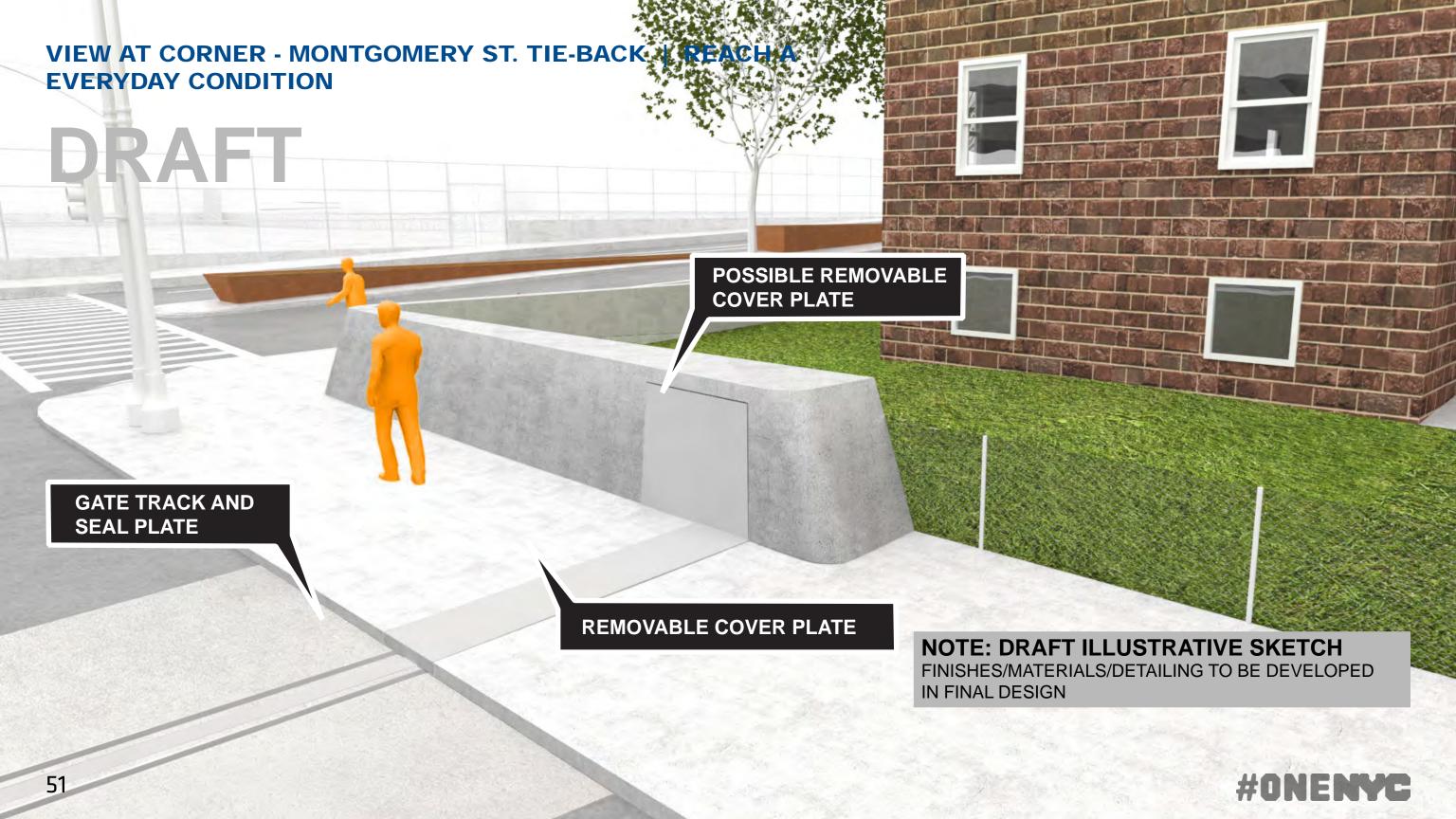
### **REVISED CONCEPT PLAN REACHES A-C**



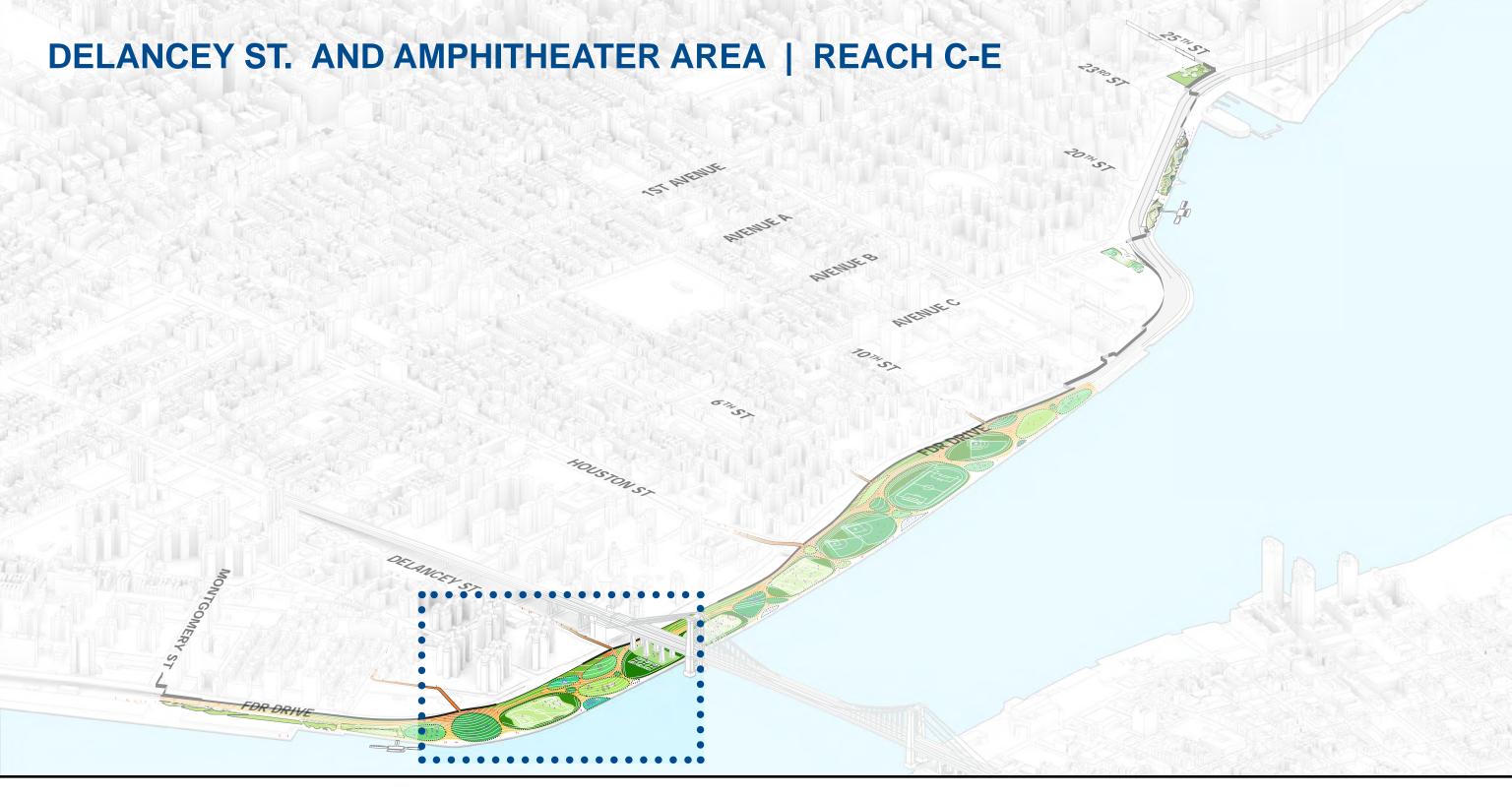












## **EXISTING CONDITION | REACHES C-E**





SPORTS FIELD - SYNTHETIC TURF

GRASSED / PLANTED AREA

--- FENCE

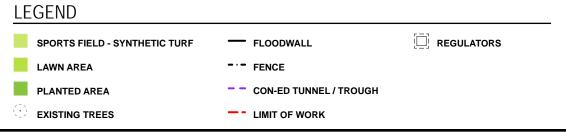
• EXISTING TREES





## REVISED CONCEPT PLAN | REACHES C-E























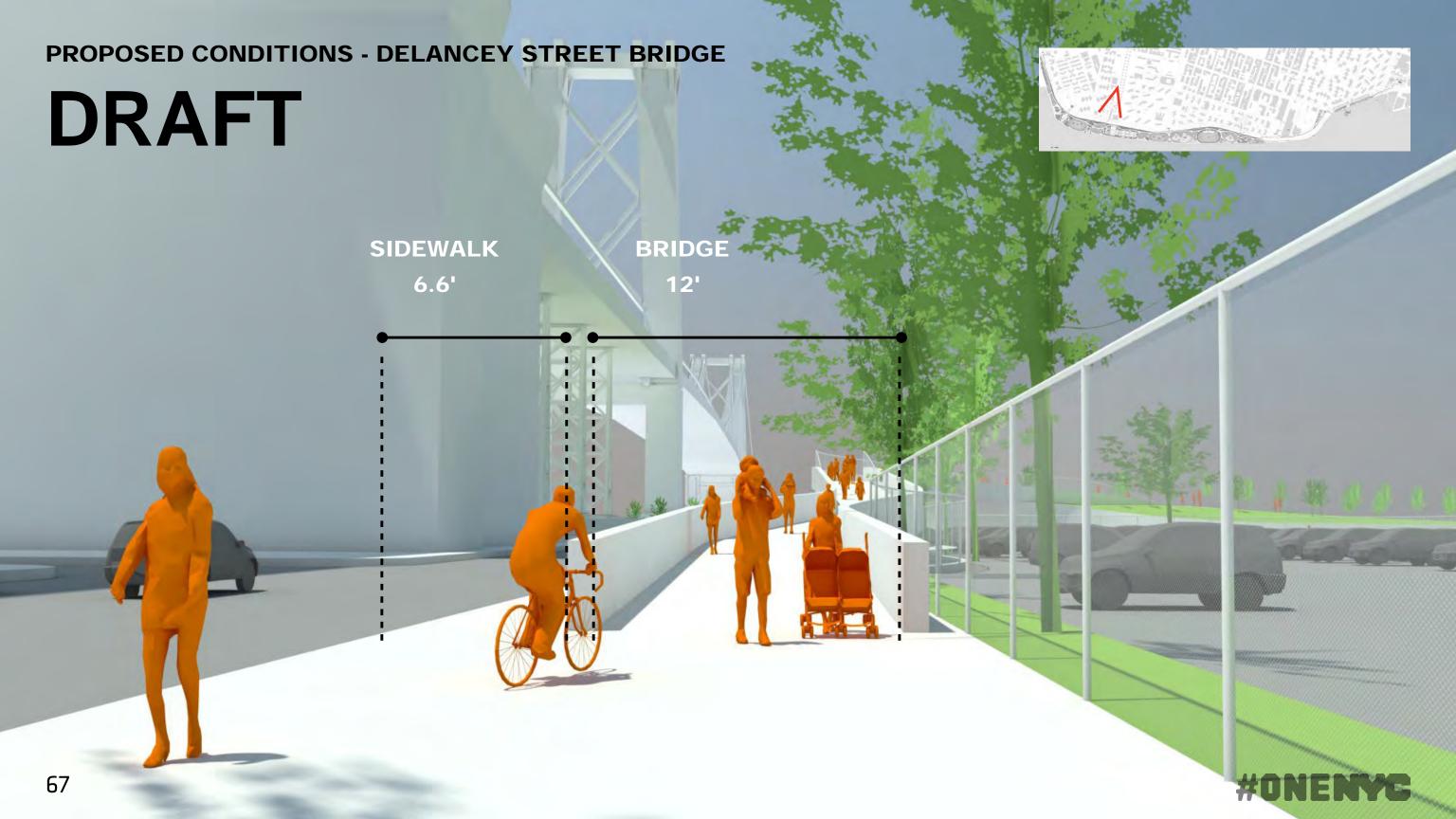


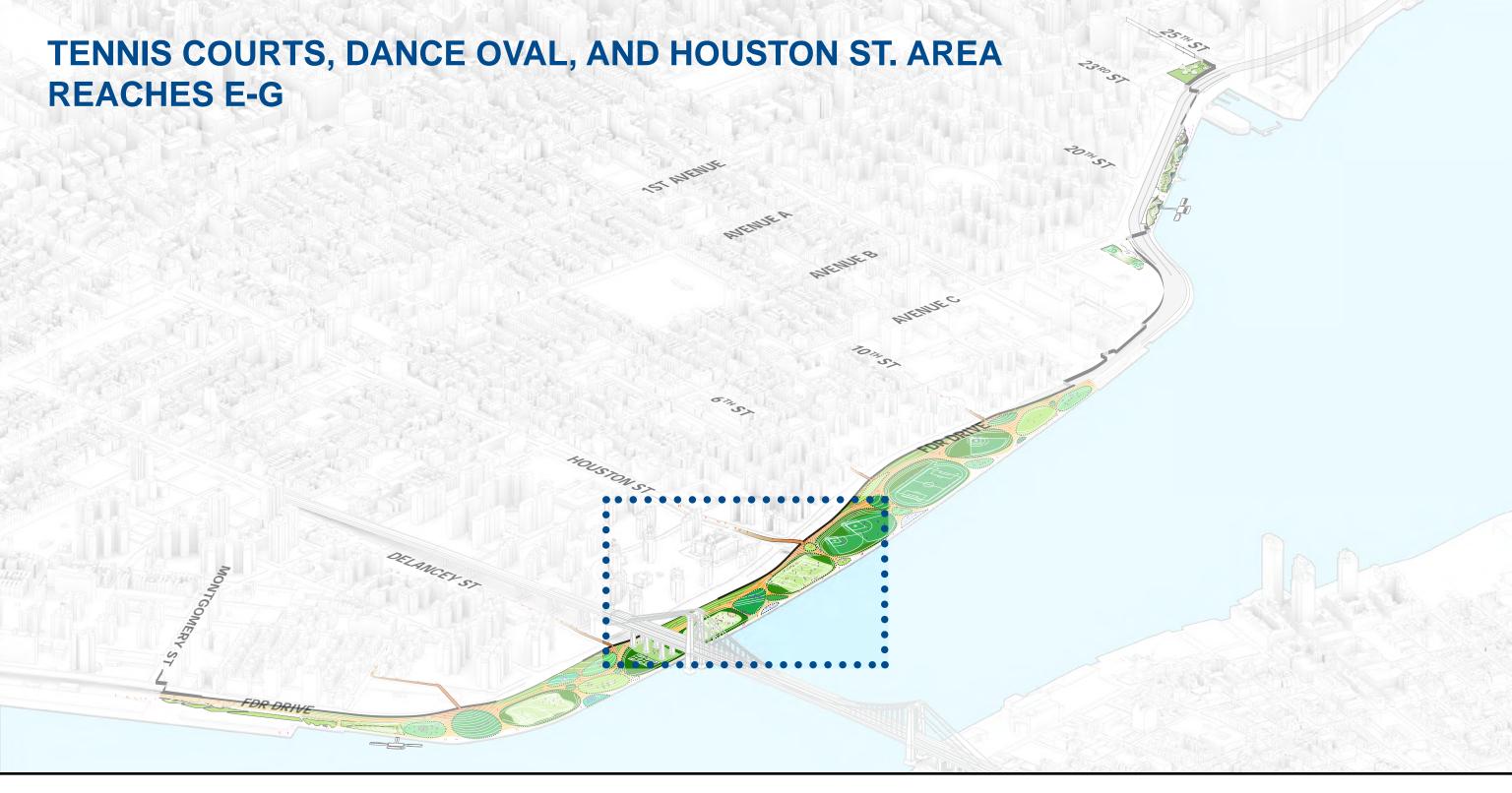




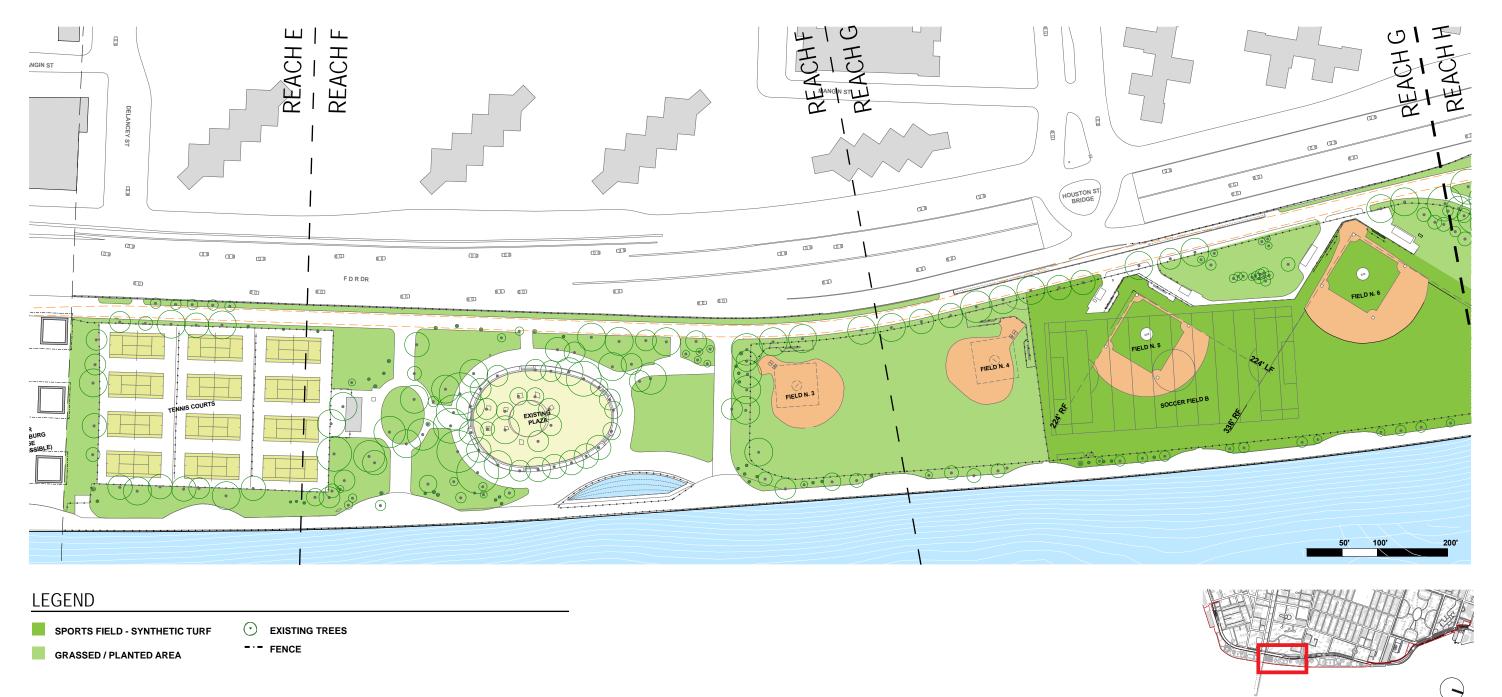




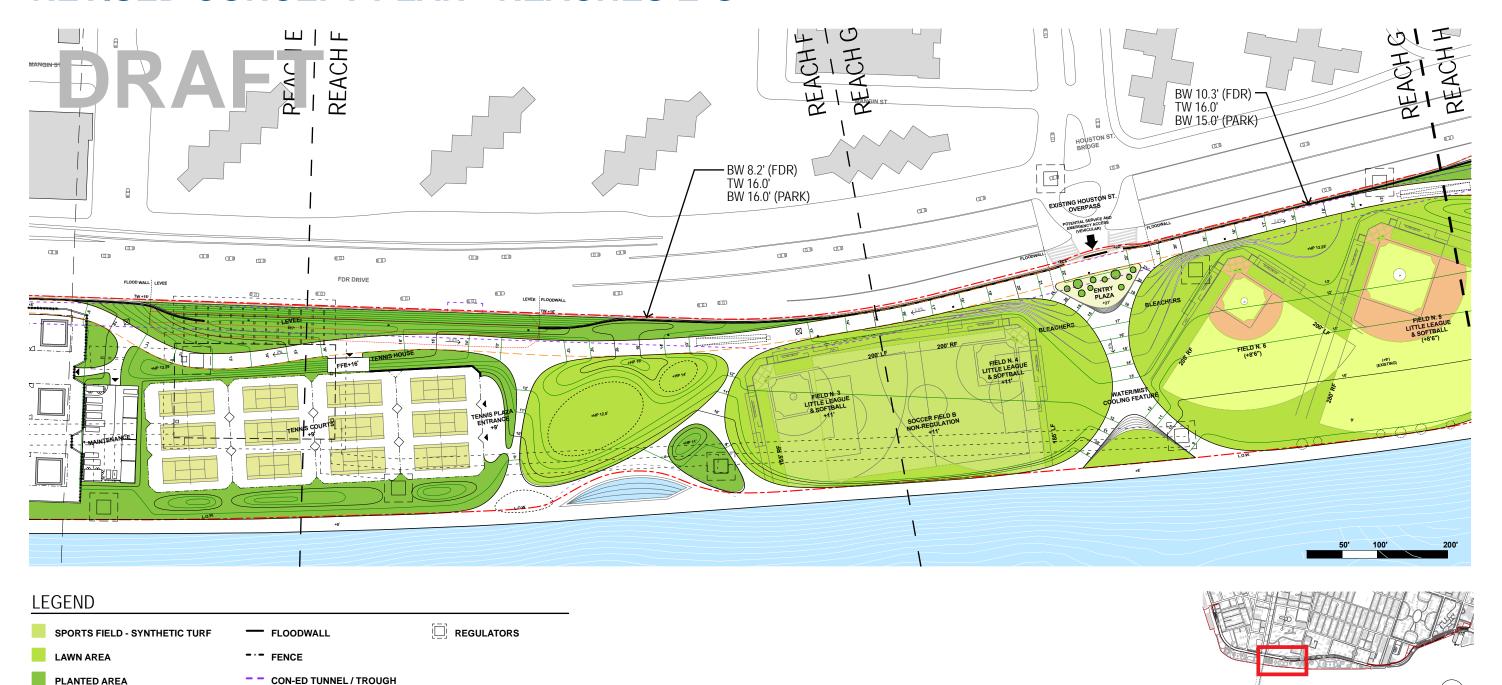




### **EXISTING CONDITIONS - REACHES E-G**



### **REVISED CONCEPT PLAN - REACHES E-G**



EXISTING TREES

- LIMIT OF WORK





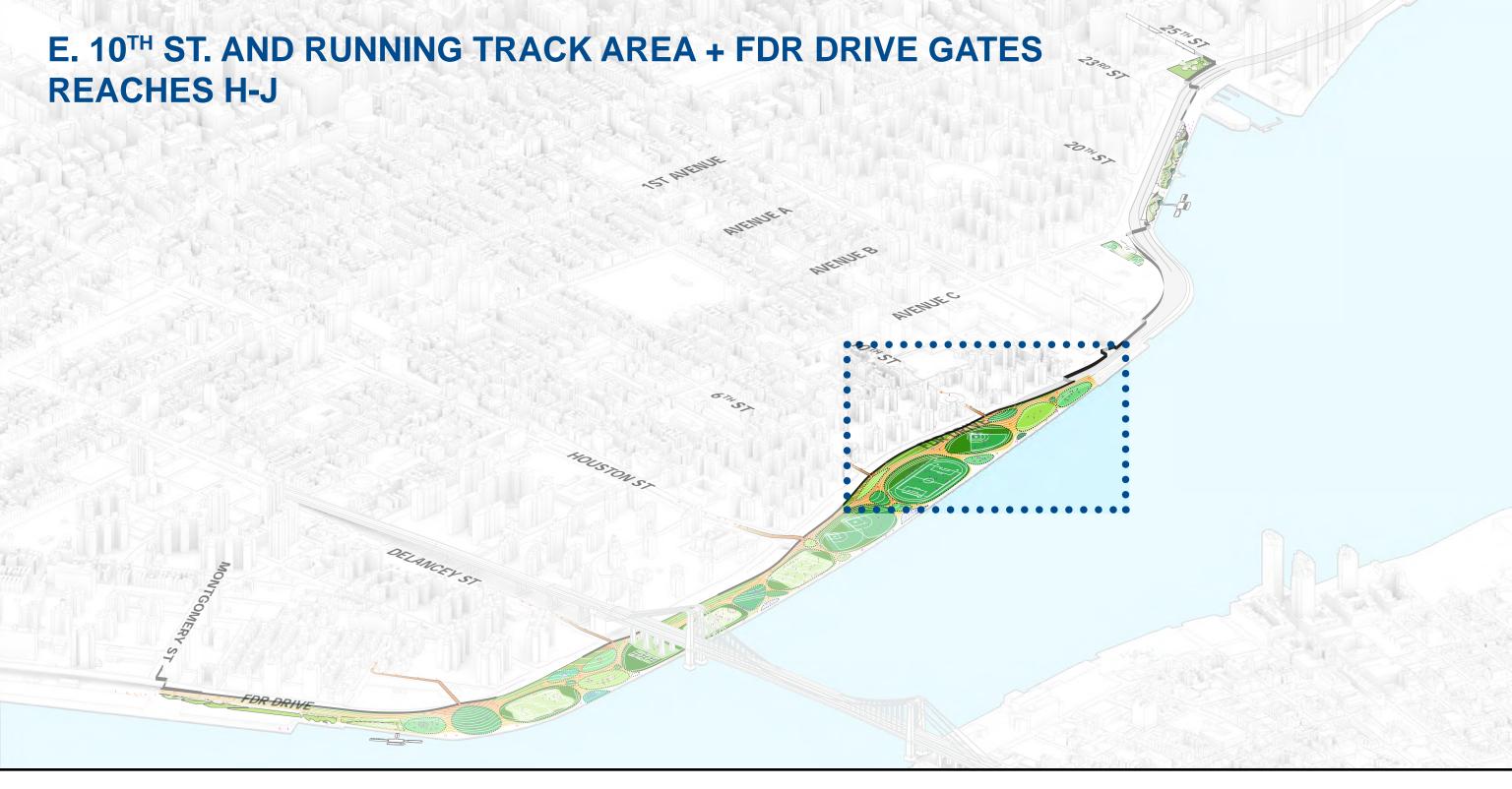


#### PROPOSED CONDITIONS - VIEW FROM BARUCH HOUSING SECOND FLOOF

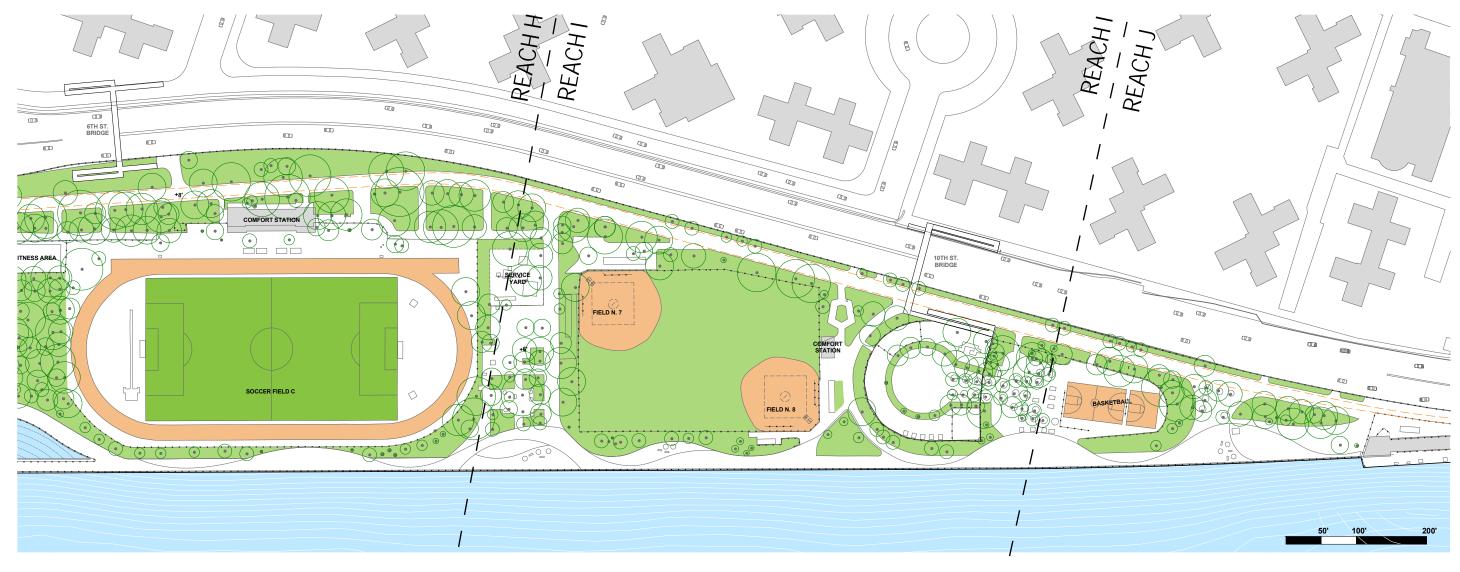
# DRAFT







#### **EXISTING CONDITIONS - REACHES H-J**



#### LEGEND

SPORTS FIELD - SYNTHETIC TURF

GRASSED / PLANTED AREA

• EXISTING TREES

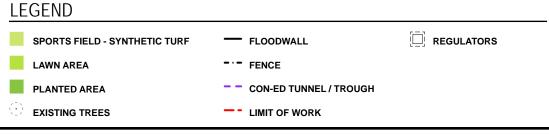
--- FENCE





#### **REVISED CONCEPT PLAN - REACHES H-J**



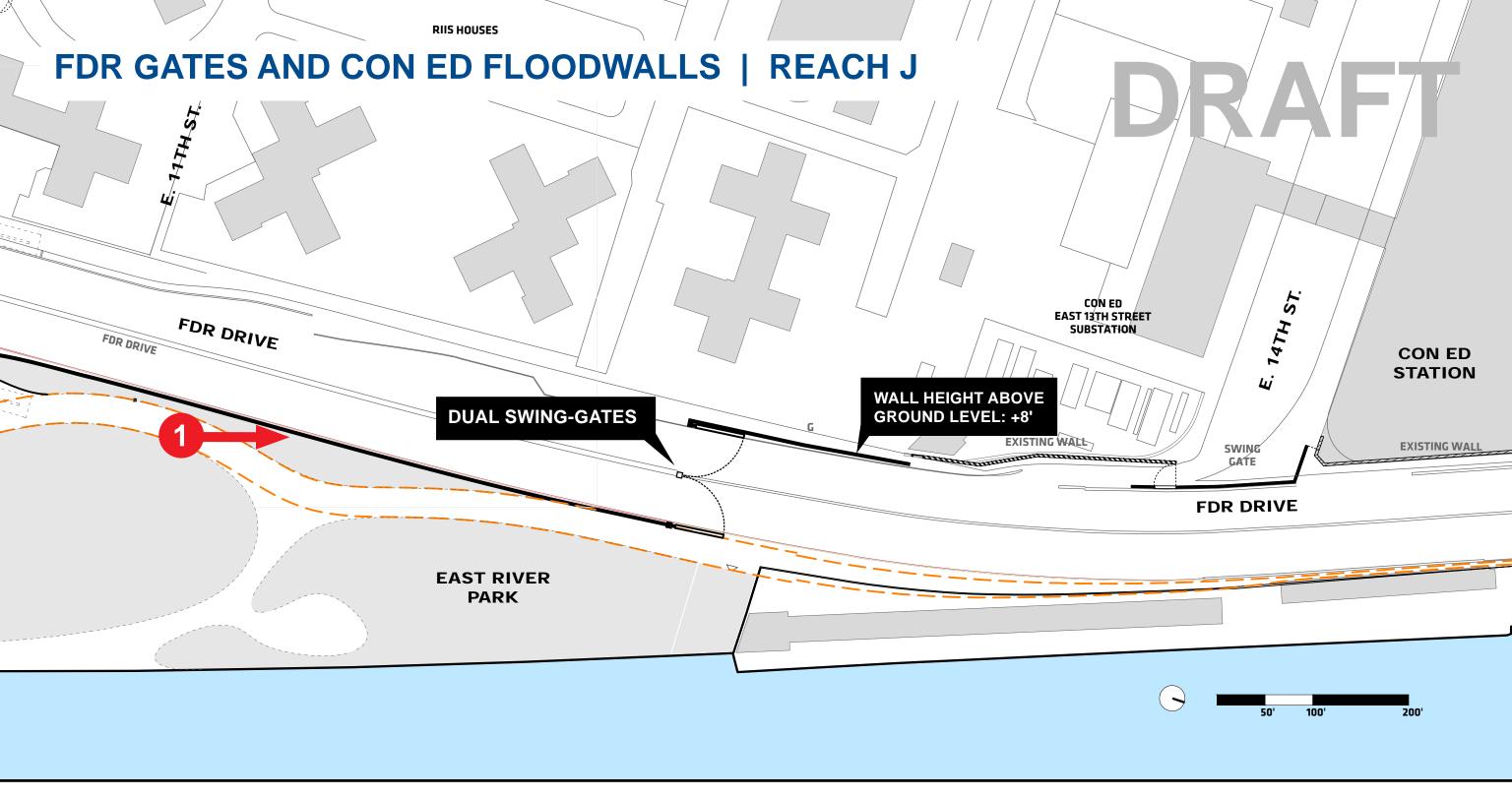




















- 1. Project Status
- 2. Project Area 1 Inputs and Considerations
- 3. Concept Design Update
- 4. Next Steps/Discussion

#### **NEXT STEPS**

### Community Engagement and Revised Concept Roll-Out

#### **CB3/CB6 Waterfront Task Force Meeting**

January 2017 (Date/Time/Location, TBD)

#### Community Board Meeting(s) – related to PDC Design Review

Late-Winter/Early-Spring (Dates/Times/Locations, TBD)

#### **CB3/CB6 Waterfront Task Force Meeting**

Spring 2017 (Date/Time/Location, TBD)

#### **Ongoing Stakeholder Outreach/Meetings**

Winter/Spring 2017



# Visit Us! www.nyc.gov/escr

E-Mail: nycresiliency@cityhall.nyc.gov Twitter: @NYClimate

## Q+A/Breakout